Appendix

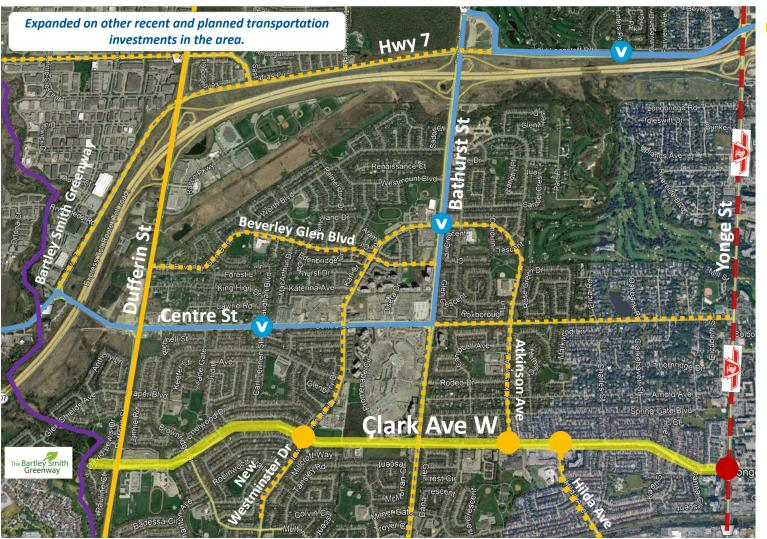
Clark Avenue Multi-Modal Transportation Corridor Retrofit Project





CONNECTED & INTEGRATED TRANSPORTATION NETWORK

Thornhill Neighbourhood, City of Vaughan



Clark Ave Project Corridor

Existing Cycle Tracks and Bus Rapid Transit

Extension of the existing 5.5kms of dedicated bus lanes, raised cycle tracks and wide sidewalks in the area opened in January 2020 as part of an overall 12.6 km regional bus rapid transit system (VivaNext Rapidway Project on Centre and Bathurst Streets)

Existing Buffered Bike Lanes

Connection to existing buffered bike lanes on Dufferin Street

Future Subway Station and Extension

Connection to the proposed 7.4 km subway extension and Clark Avenue Subway Station (Yonge North Subway Extension Project) and intermodal hub at the easterly limit which is York Region's top transit priority by 2030

Existing Multi-use Trail The Bartley Smilt Greenway

Connection to an 15 km trail (Bartley Smith Greenway) and future 100 km Vaughan Super Trail at the westerly limit

Planned Cycle Tracks/ Buffered Bike Lanes

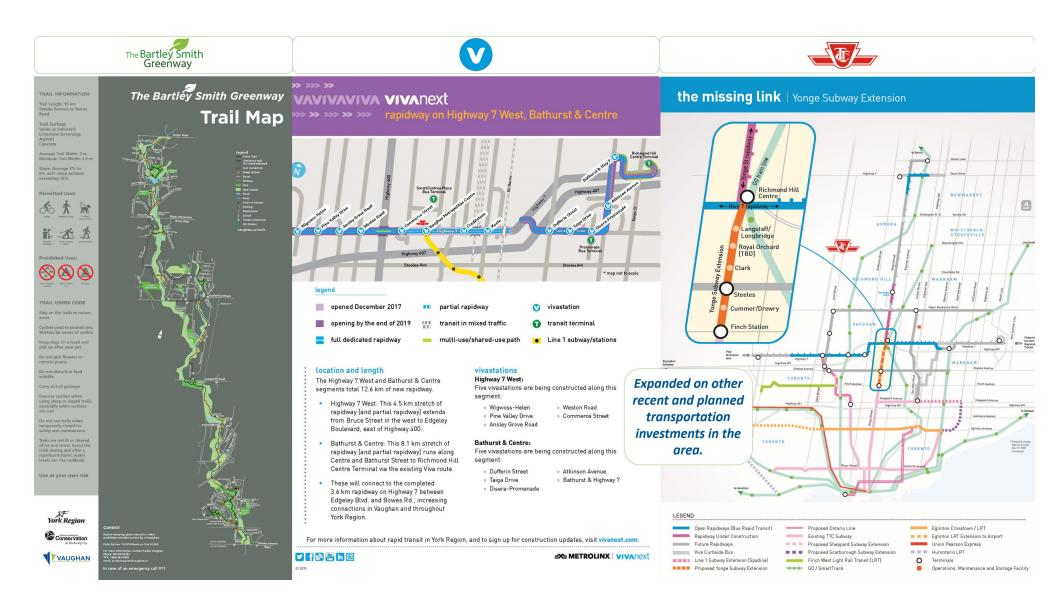
Connection to other planned cycle tracks or buffered bike lanes in the area

Intersections incorporate future cross-street cycle tracks

Integration of future cycling facilities at three cross streets (New Westminster Drive, Atkinson Avenue and Hilda Avenue) to avoid intersection re-work when these facilities are implemented

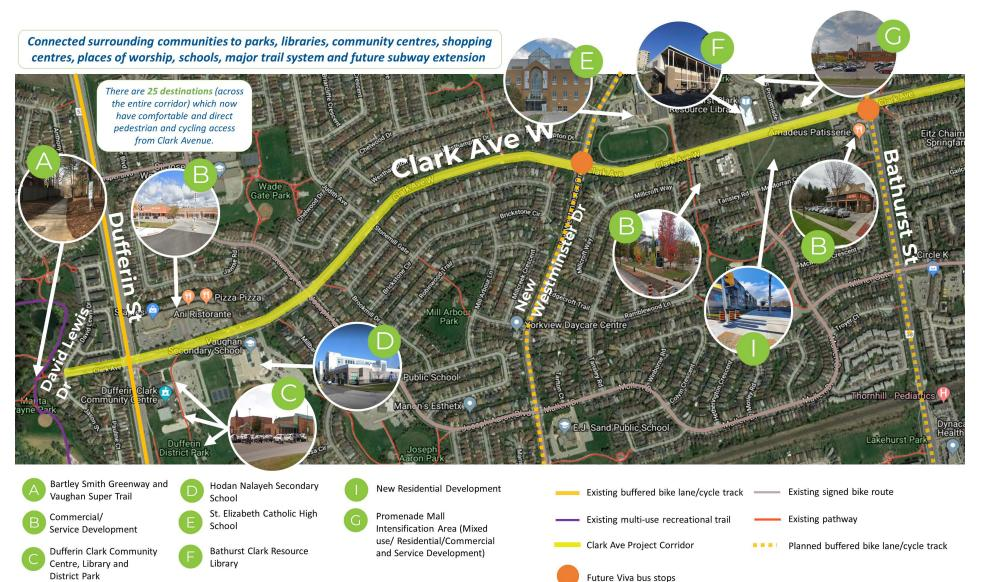
CONNECTED & INTEGRATED TRANSPORTATION NETWORK

Other Recent & Planned Transportation Investments



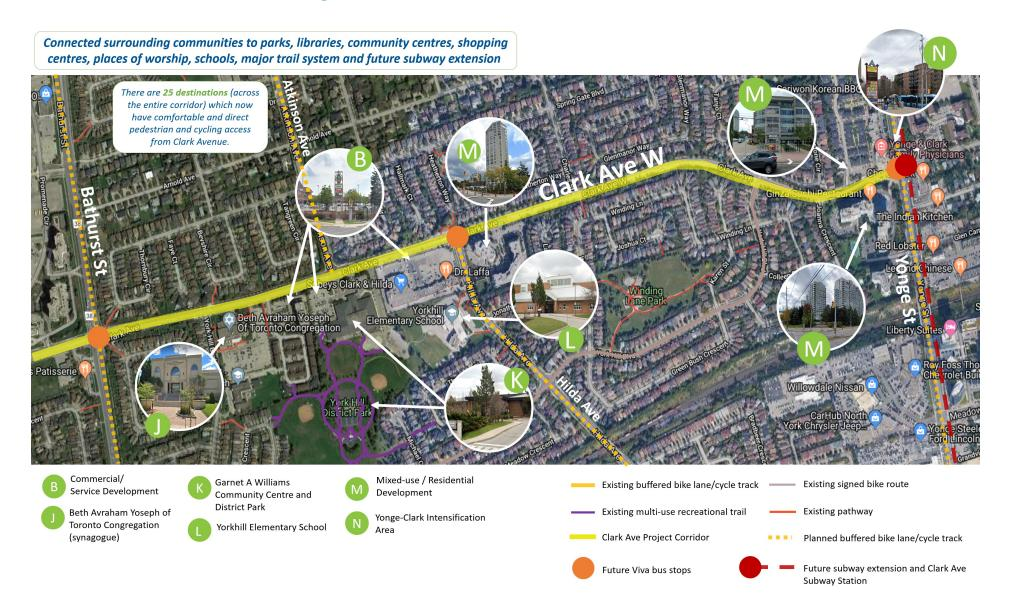
CONNECTED & INTEGRATED TRANSPORTATION NETWORK

Clark Avenue (David Lewis Drive to Bathurst Street) - 2.3 km



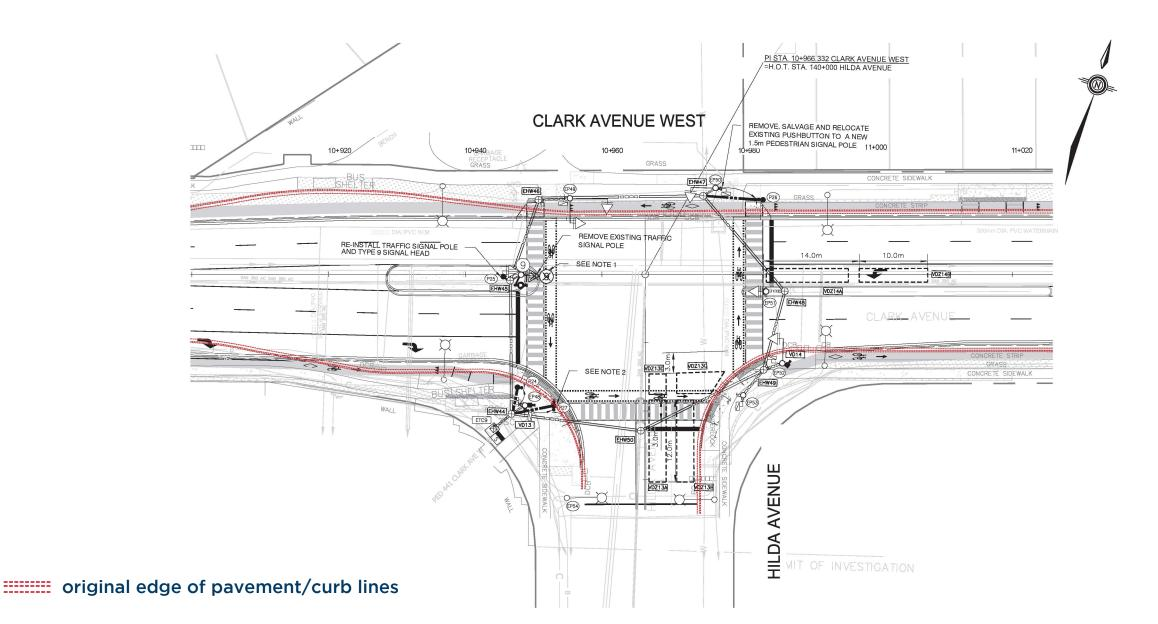
CONNECTED & INTEGRATED TRANSPORTATION NETWORK

Clark Avenue (Bathurst Street to Yonge Street) - 2.2 km



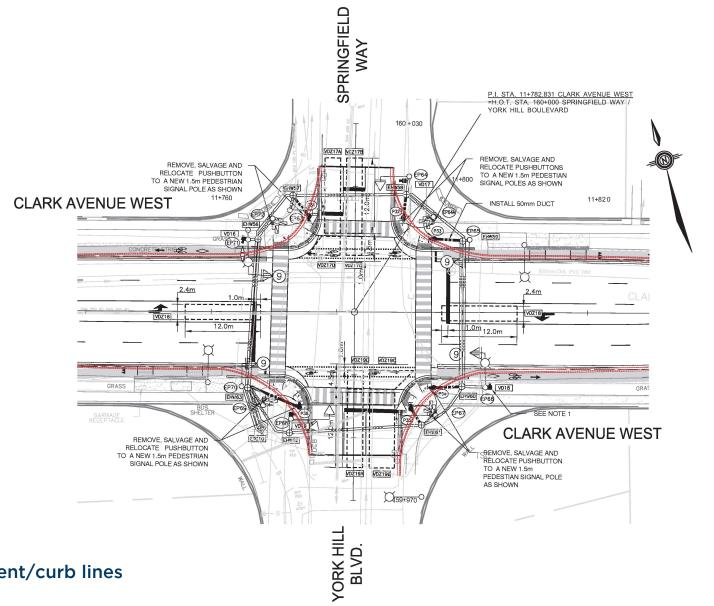
Appendix: Destination Extract

EXHIBIT #1: MAJOR INTERSECTION EXAMPLE



Appendix: Destination Extract

EXHIBIT #2: MINOR INTERSECTION EXAMPLE



CONSTRUCTION













CONSTRUCTION & POST-CONSTRUCTION















BEFORE & AFTER COMPARISONS













BEFORE & AFTER COMPARISONS

















AERIAL VIEWS | KEY DESTINATIONS ALONG THE CORRIDOR



Yorkhill Elementary School



Vaughan Secondary School



St. Elizabeth Catholic High School



Garnet A. Williams Community Centre



Dufferin Clark District Park



Dufferin Clark Community Centre



Bathurst Clark Resource Library



Nearby Bus Rapid Transit