

# **ELECTION SIGNS** GUIDE FOR REGIONAL ROADS



# **Election Signs**

**Guide for Regional Roads** 

## **Executive Summary**

This Election Sign Guide outlines the criteria set out in York Region's Sign Bylaw. York Region's Sign Bylaw No. 2015-36 was enacted by York Regional Council on September 21, 2006 and amended on June 26, 2015. This bylaw regulates the sign placement, duration and specifications on Regional roads.

## **Table of Contents**

Registration	3
Sign Size	
Sign Placement	3
Placement Restriction Diagram	4
Installation and Removal of Signs	5
Safety Precautions	5
Election Sign Recovery	6
Election Sign Recycling	7
Restriction Maps	Maps Tab
Bylaw and Amendments	Visit york.ca

This is available in an online format on york.ca

This document applies to election signs on Regional roads only. For bylaws relating to local roads, please consult your local municipality.

# Registration

A non-refundable Election Sign Permit fee may be applied per candidate per local municipality in which candidates or third party advertisers seek to install signs.

# Sign Size

Signs must be in proper repair and not exceed 1.22 metres (4 feet) high and 1.22 metres (4 feet) wide.

## Sign Placement

Reference page (4) for a sign restriction diagram

- Signs are only permitted at intersections on Regional roads
- No candidate, registered third party or registered third party advertiser shall place more than two signs per intersection (one per corner) at permitted Regional intersections

It is encouraged that anyone installing signs have appropriate insurance to protect themselves and cover any costs related to potential damage to utilities, infrastructure or other incidents resulting from the installation of a sign. It is the sign installer's responsibility to obtain any necessary utility clearances from Ontario One-Call.

Signs cannot be placed:

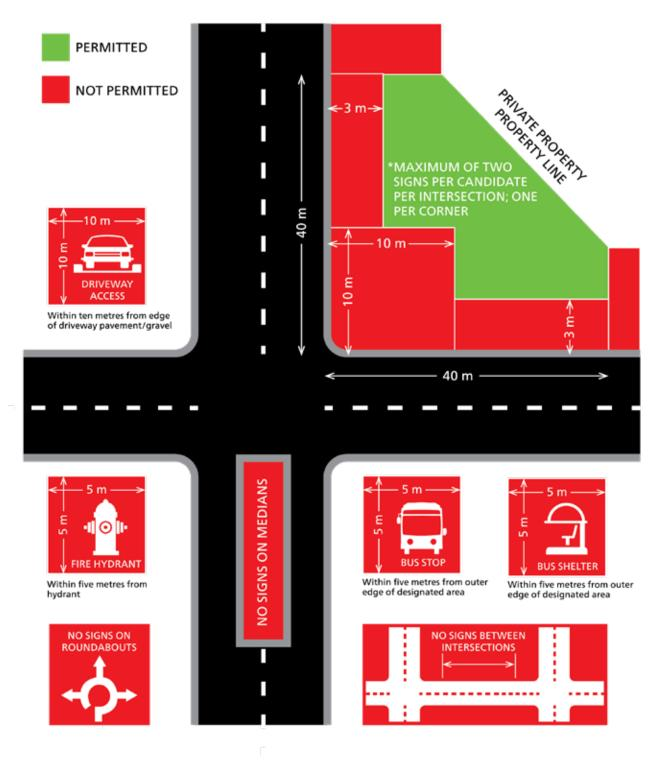
- Within 40 metres (131 feet) from the edge of the pavement of the intersecting road
- At any restricted intersections due to property constraints (see the sign restriction maps in the maps section)
- In a location that impairs or obstructs the visibility of motorists or pedestrians or warning devices including railway, traffic or municipal signs
- On any centre median, traffic island or centre boulevard within a road allowance
- Within five metres (17 feet) from a fire hydrant, transit shelter or bus stop
- Within three metres (10 feet) lateral distance from the edge of the road pavement or back of curb
- Within ten metres (33 feet) lateral distance from intersection or driveway pavement edge

If sign placement does not comply with the bylaw, signs will be removed for public safety.

## **Placement Restriction Diagram**

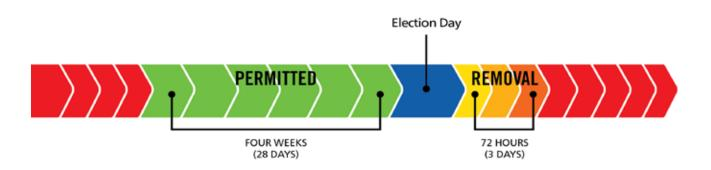
Signs are only permitted at intersection corners on Regional roads, within 40 metres of the corners.

NOTE: NOT TO SCALE



## **Installation and Removal of Signs**

- Installation and removal of signs is the responsibility of election candidates
- Election signs are permitted 24 hours per day, seven days per week only during the period commencing at 10 a.m. on the 28th day prior election day
- 72 hours following the close of the polls all signs must be removed from the Regional road intersections
- Signs placed in contrary to York Region's Sign Bylaw will be removed by York Region and/or local municipal staff
- Signs that are removed due to non-compliance will be held until after election day



## **Safety Precautions**

When installing/removing election signs, take proper safety precautions to ensure your safety and the safety of the public, including reducing driver distractions. Safety tips include:

- All persons working near roadways shall wear reflective vests/bright clothing and safety footwear
- Signs should be installed and removed between 9:30 a.m. and 3:30 p.m., outside of peak travel times
- Vehicles should be parked in such a way to minimize the impact to other motorists, pedestrians and cyclists
- A road occupancy permit will be required if any lanes are blocked. Information about road permits is available on york.ca/roadpermits
- Stay clear of any maintenance or construction operations and equipment
- Ensure signs are properly secured to avoid being blown away

## **Election Sign Recovery - BY APPOINTMENT ONLY**

Signs can only be recovered after the election, and will be available for pick-up 72 hours after election day. To recover non-compliant signs, please contact the district facility where the signs where placed:

- Southwest District Facility **City of Vaughan** 1-877-464-9675 ext. 75320 or 75181
- Southeast District Facility • Town of Richmond Hill 1-877-464-9675 ext. 76932 or 76933
- **Central District Facility** ٠ Town of Newmarket 1-877-464-9675 ext. 76934 or 76025
- North District Facility • Town of Georgina 1-877-464-9675 ext. 75171 or 77691



## **Election Sign Recycling**

Following the election, candidates are welcome to recycle coroplast (corrugated plastic) election signs at the York Region Waste Depots listed below. Please note, only coroplast campaign signs are accepted. Plastic film signs will not be accepted. All fasteners, wood or metal stakes and wires must be removed prior to drop-off. For locations, visit york.ca/wastedepots or call 1-866-665-6752. Signs will be accepted at these locations for seven days following the election date.

## **Dropoff Locations, Dates and Hours**

## **Elgin Mills Community Environmental Centre**

1124 Elgin Mills Road East Town of Richmond Hill

Monday	Closed
Tuesday	Closed
Wednesday	8:30 a.m. to 4:30 p.m.
	8:30 a.m. to 4:30 p.m.
Friday	8:30 a.m. to 4:30 p.m.
Saturday	8:30 a.m. to 4:30 p.m.
	8:30 a.m. to 3:30 p.m.



### **McCleary Court Community Environmental Centre**

130 McCleary Court City of Vaughan

Monday	Closed
Tuesday	Closed
Wednesday	8:30 a.m. to 4:30 p.m.
	8:30 a.m. to 4:30 p.m.
Friday	8:30 a.m. to 4:30 p.m.
Saturday	8:30 a.m. to 4:30 p.m.
Sunday	8:30 a.m. to 3:30 p.m.

Closed civic and statutory holidays.

### **Georgina Transfer Station**

23068 Warden Avenue Town of Georgina

Monday	8 a.m. to 5 p.m.
Tuesday	
Wednesday	8 a.m. to 5 p.m.
Thursday	8 a.m. to 5 p.m.
Friday	8 a.m. to 5 p.m.
Saturday	8 a.m. to 5 p.m.
Sunday	Closed

Closed civic and statutory holidays.







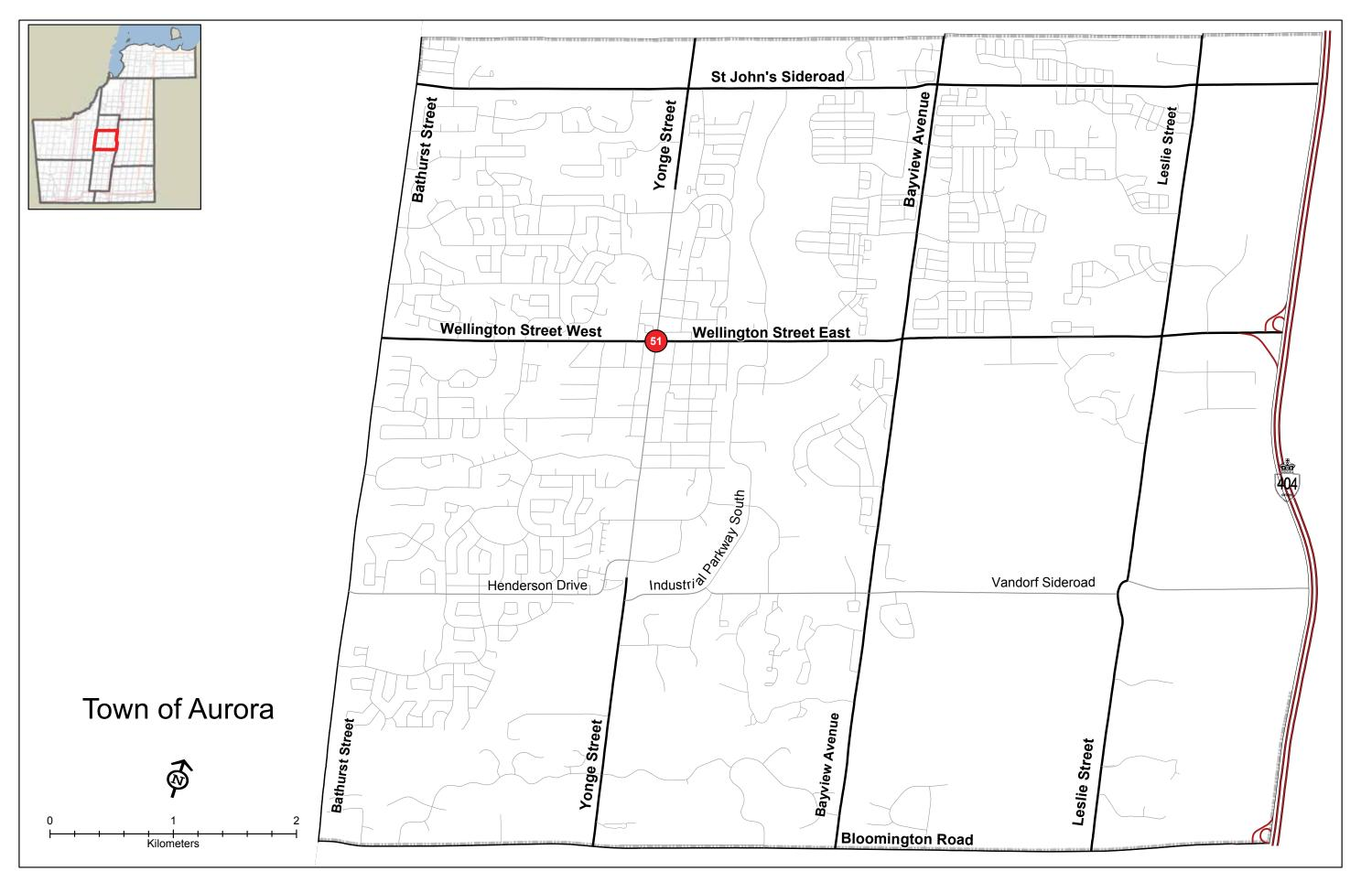
Sign Restricted Intersections Maps

# **Town of Aurora Sign Restricted Intersections**

The bold lines on the map indicate roads owned by York Region. Any municipal road that crosses one of these Regional roads is considered a Regional intersection.



Wellington Street East and Yonge Street/Wellington Street West

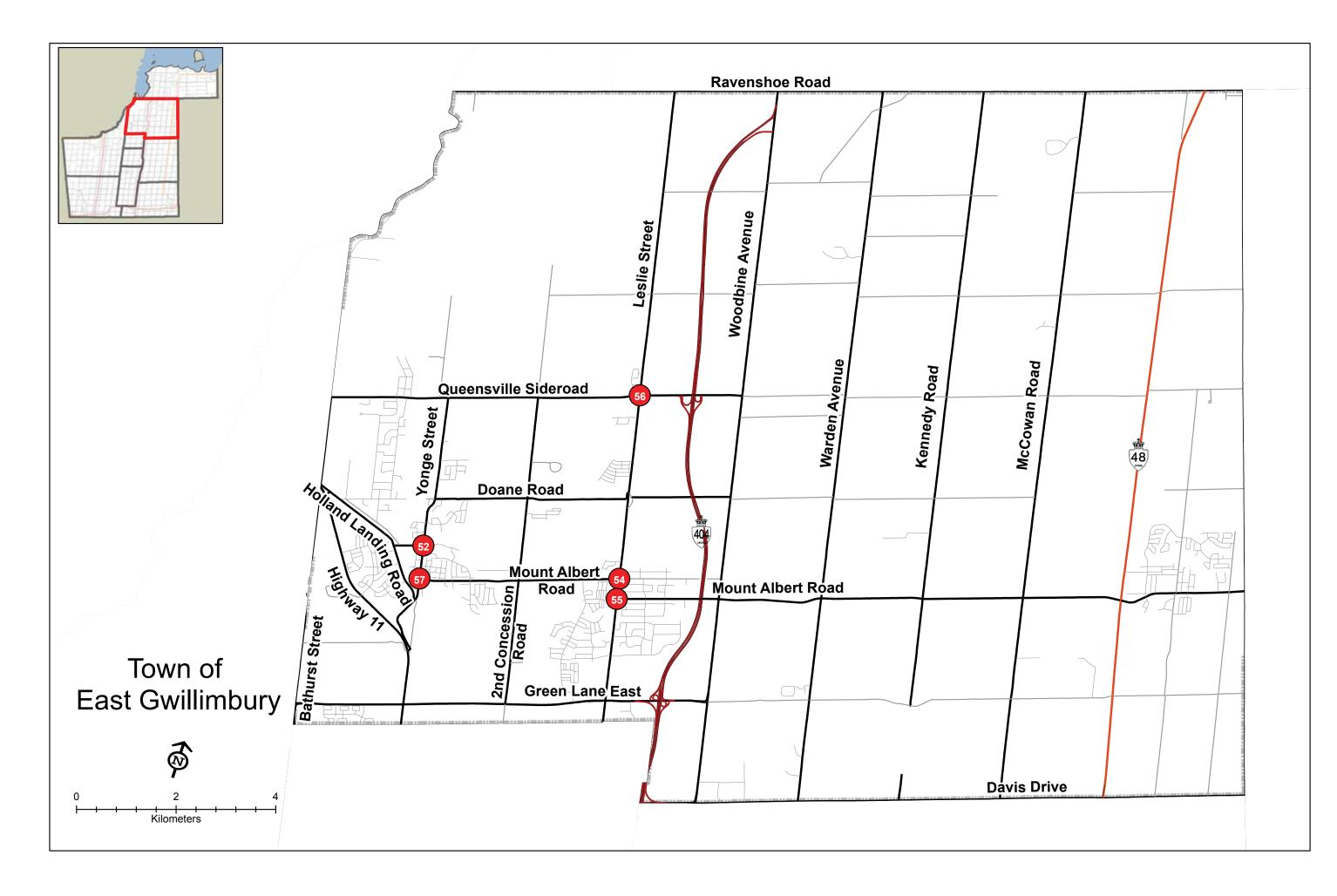


= Signs Restricted

# Town of Aurora Sign Restricted Intersections

# **Town of East Gwillimbury Sign Restricted Intersections**

- 52 Bradford Street and Yonge Street/Thompson Drive
- 54 Leslie Street and Farr Avenue/Mount Albert Road
- 55 Leslie Street and Mount Albert Road
- 56 Leslie Street and Queensville Sideroad
- 57 Mount Albert Road and Yonge Street/Queen Street

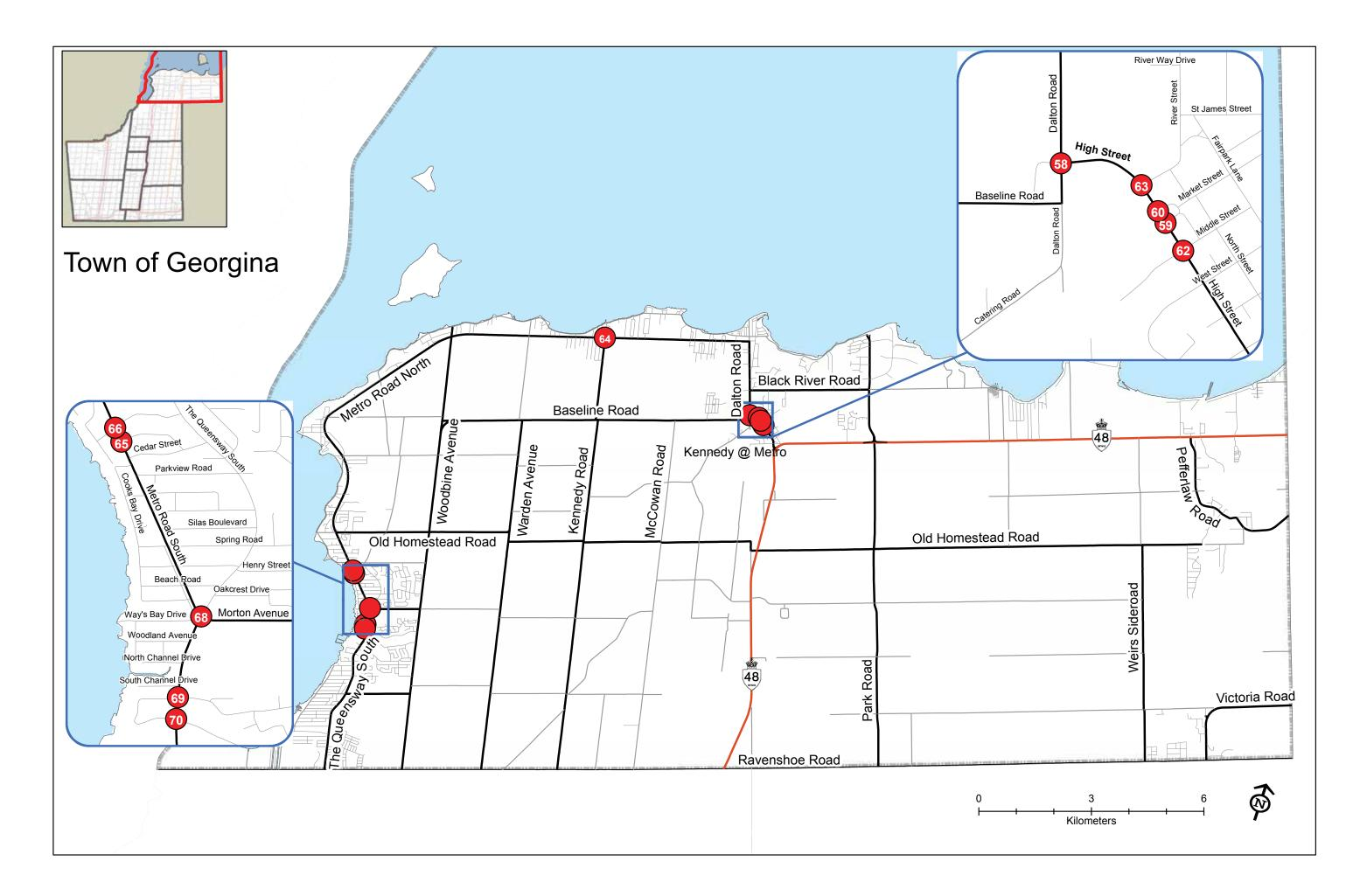






# **Town of Georgina Sign Restricted Intersections**

- 58 Dalton Road and McDonough Avenue/High Street
- 59 High Street South and Market Square Crescent
- 60 High Street North and Market Square Crescent
- 62 High Street and Middle Street
- 63 High Street and River Street
- 64 Kennedy Road and Metro Road North
- 65 Metro Road South and Frederick Street
- 66 Metro Road South and Simcoe Avenue
- 67 The Queensway South and Cameron Crescent
- 68 The Queensway South and Metro Road South/Morton Avenue
- 69 The Queensway South and Richmond Park Drive
- 70 The Queensway South and Riveredge Drive/Cameron Crescent

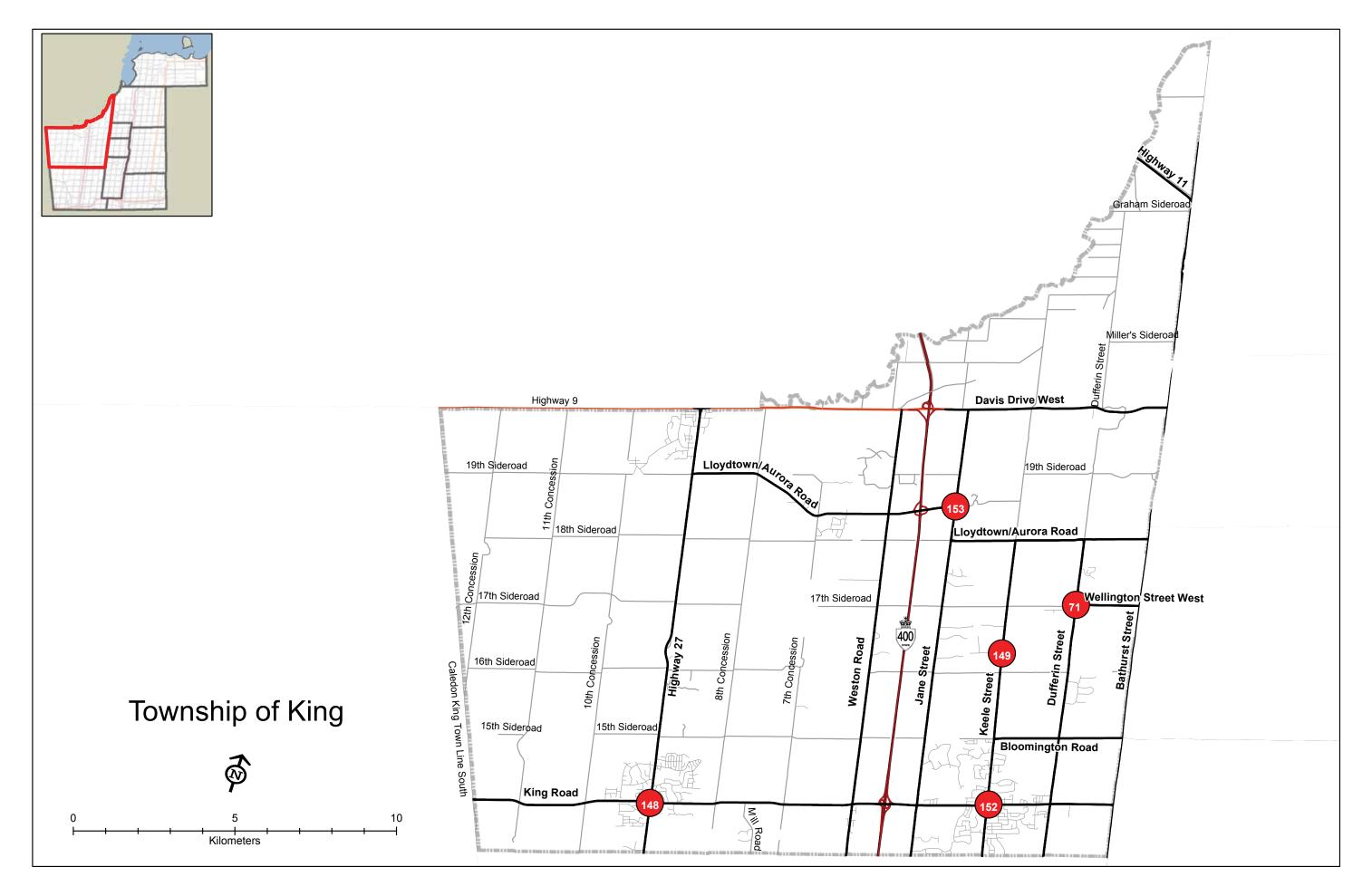




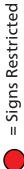


# **Township of King Sign Restricted Intersections**

- 71 Wellington Street West and Dufferin Street
- 148 Highway 27 and Old King Road
- 149 Keele Street and Cavell Avenue
- 152 King Road and Hoop Street
- 153 Lloydtown/Aurora Road and Jane Street/Kettleby Road







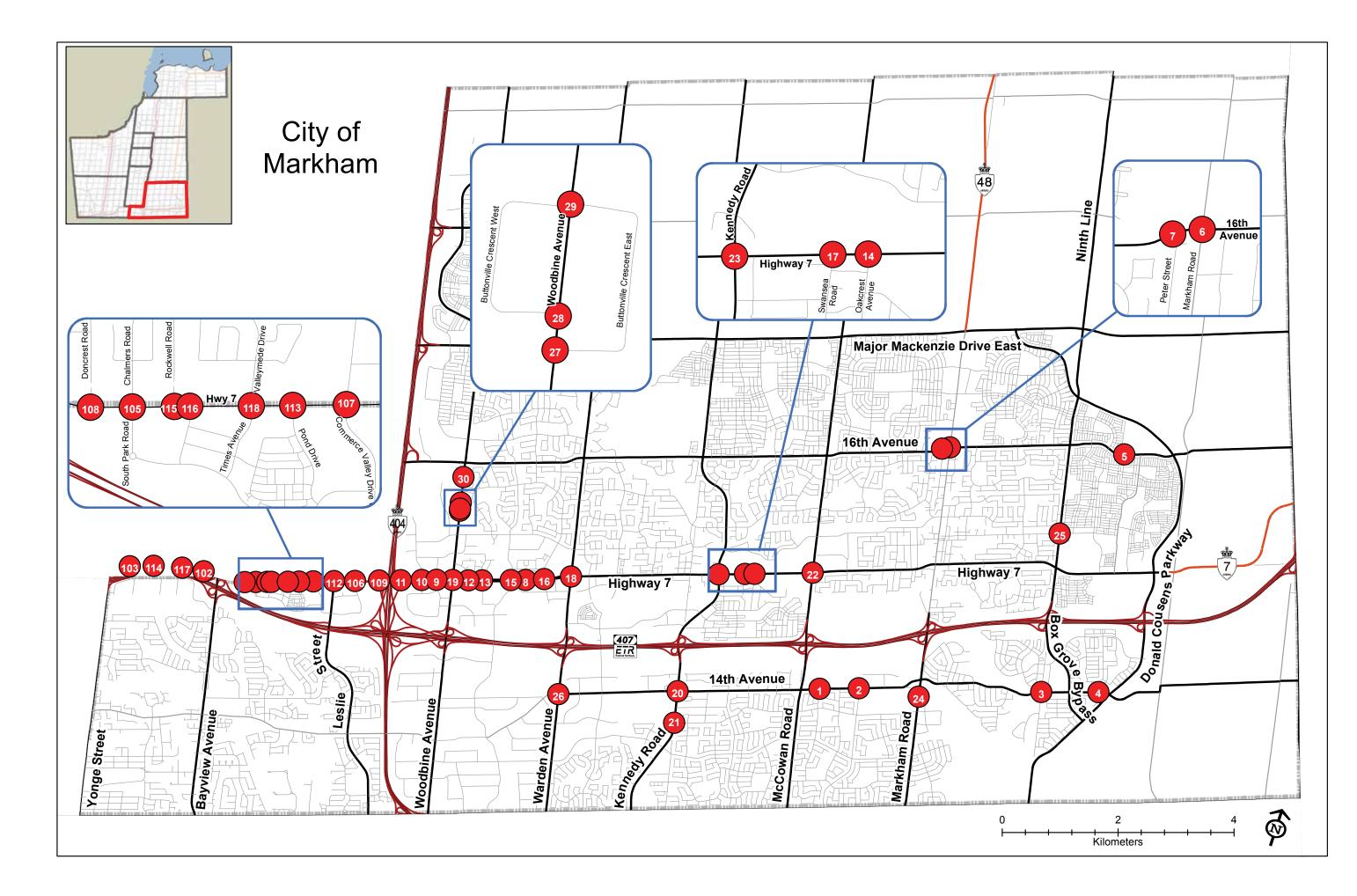
# **City of Markham Sign Restricted Intersections**

The bold lines on the map indicate roads owned by York Region. Any municipal road that crosses one of these Regional roads is considered a Regional intersection.

1	14th Avenue and Coppard Avenue	21	Kennedy Road and Highglen Avenue	114	Highv
2	14th Avenue and Middlefield Road	22	McCowan Road and Highway 7	115	Highv
					-
3	14th Avenue and Ninth Line	23	Kennedy Road and Highway 7	116	Highv
4	14th Avenue and Vettese Court	24	Markham Road and Armadale Square	117	Highv
5	16th Avenue and Black Creek Drive	25	Ninth Line and Church Street	118	Highv
6	16th Avenue and Main Street Markham North / Highway 48	26	Warden Avenue and 14th Avenue/Alden Road		
7	16th Avenue and Peter Street	27	Woodbine Avenue and Buttonville Crescent East		
		28	Woodbine Avenue and Buttonville Crescent West		
8	Highway 7 and Circa Drive	29	Woodbine Avenue and Buttonville Crescent		
9	Highway 7 and Cochrane Drive/Frontenac Drive		West / Buttonville Crescent East		
10	Highway 7 and East Valhalla Drive / Allstate Parkway	30	Woodbine Avenue and Natasha Way		
11	Highway 7 and Exit 27	102	Highway 7 - Bayview Avenue Ramp and Highway 7		
12	Highway 7 and Lunar Crescent	103	Highway 7 - Yonge Street Ramp and Highway 7		
13	Highway 7 and Montgomery Court / Fairburn Drive	105	Highway 7 and Chalmers Road / South Park Road		
14	Highway 7 and Oakcrest Avenue	106	Highway 7 and Commerce Valley Drive East / East Beaver Creek Road		
15	Highway 7 and Rodick Road		East beaver Creek Road		
16	Highway 7 and South Town Centre Boulevard / Town Centre Boulevard	107	Highway 7 and Commerce Valley Drive West / West Beaver Creek Road		
		108	Highway 7 and Doncrest Road		
17	Highway 7 and Swansea Road	109	Highway 7 and Exit 27		
18	Highway 7 and Warden Avenue				
19	Highway 7 and Woodbine Avenue	112	Highway 7 and Leslie Street		
20	Kennedy Road and 14th Avenue	113	Highway 7 and Pond Drive		

- hway 7 and Red Maple Road
- hway 7 and Rockwell Road
- hway 7 and Saddlecreek Drive
- hway 7 and Silver Linden Drive

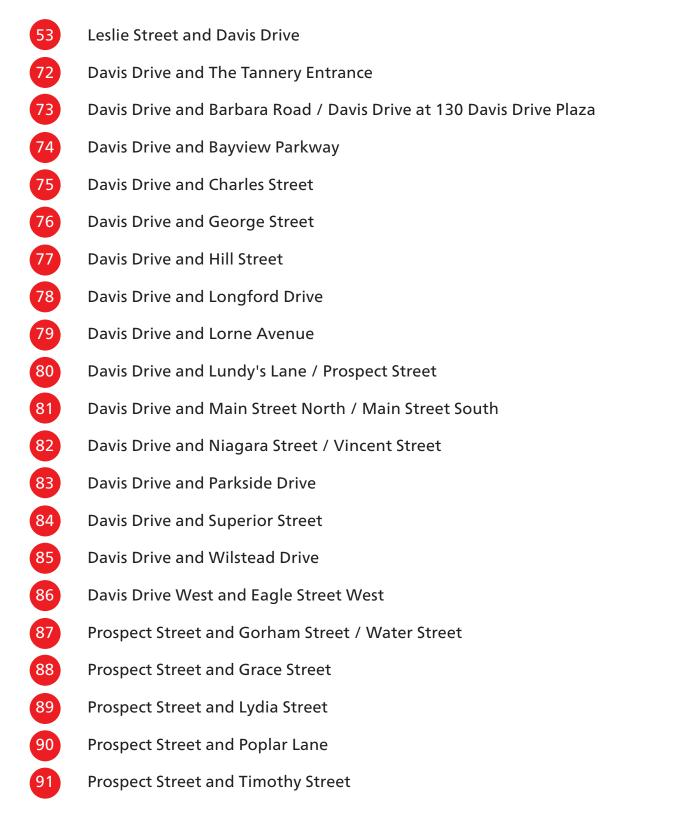
## hway 7 and Valleymede Drive/Times Avenue



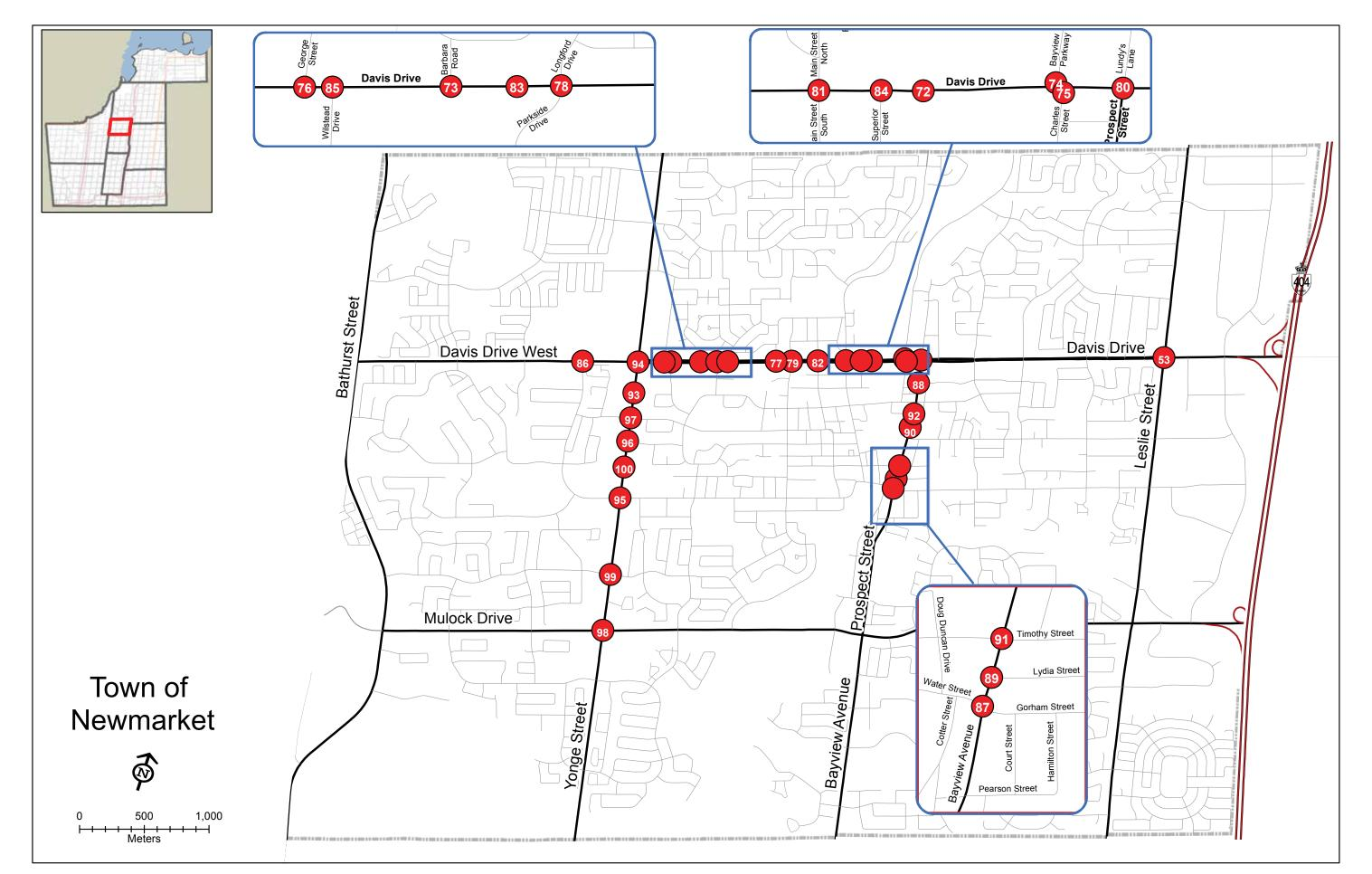


= Signs Restricted

# **Town of Newmarket Sign Restricted Intersections**







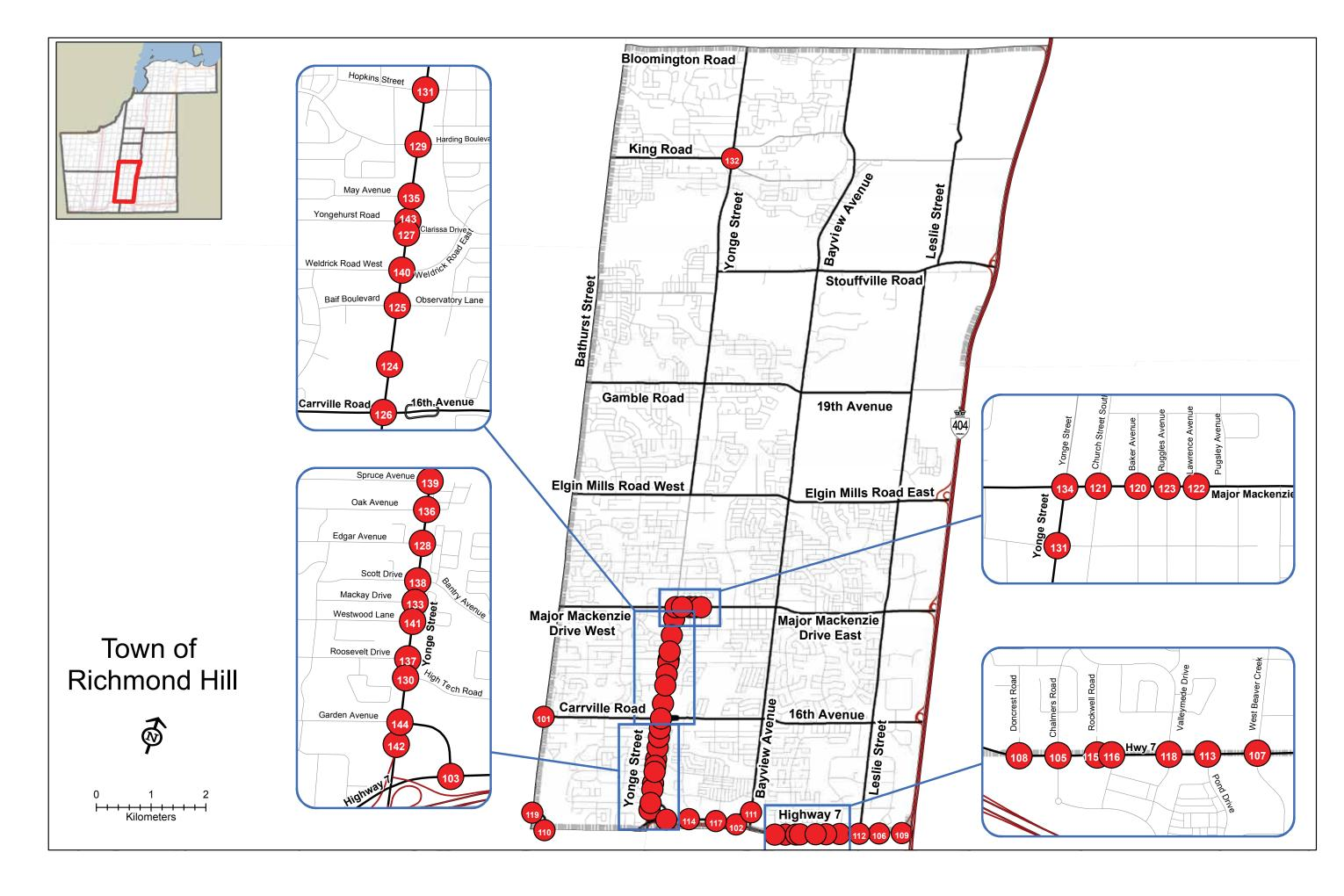


# **Town of Newmarket Sign Restricted Intersections**

# **Town of Richmond Hill Sign Restricted Intersections**

101	Bathurst Street and Carrville Road / Rutherford Road	122	Major Mackenzie Drive East and Lawrence Avenue	141	Yong
102	Highway 7 - Bayview Avenue Ramp and Highway 7	123	Major Mackenzie Drive East and Ruggles Avenue	142	Yong
103	Highway 7 - Yonge Street Ramp and Highway 7	124	Yonge Street and Hillcrest Mall Entrance /	143	Yong
105	Highway 7 and Chalmers Road / South Park Road		Super Centre Plaza	144	Yong
106	Highway 7 and Commerce Valley Drive East / East Beaver Creek Road	125 126	Yonge Street and Baif Boulevard / Observatory Lane Yonge Street and Carrville Road / 16th Avenue		Yong
107	Highway 7 and Commerce Valley Drive West /	127	Yonge Street and Clarissa Drive		
100	West Beaver Creek Road	128	Yonge Street and Edgar Avenue / Dalemount Gate		
108	Highway 7 and Doncrest Road	129	Yonge Street and Harding Boulevard West /		
109	Highway 7 and Exit 27		Harding Boulevard		
110	Highway 7 and Highway 7- Bathurst Street Ramp	130	Yonge Street and High Tech Road		
111	Highway 7 and Leslie Street	131	Yonge Street and Hopkins Street / Elmwood Avenue		
112	Highway 7 and Leslie Street	132	Yonge Street and King Road		
113	Highway 7 and Pond Drive	133	Yonge Street and Mackay Drive		
114	Highway 7 and Red Maple Road	134	Yonge Street and Major Mackenzie Drive West /		
115	Highway 7 and Rockwell Road		Major Mackenzie Drive East		
116	Highway 7 and Saddlecreek Drive	135	Yonge Street and May Avenue		
	ingitivay / and subdicercek brive	136	Yonge Street and Oak Avenue / Northern Heights Drive		
117	Highway 7 and Silver Linden Drive	137	Yonge Street and Roosevelt Drive		
118	Highway 7 and Valleymede Drive / Times Avenue		Tonge Street and Roosevert Drive		
119	Highway 7- Bathurst Street Ramp and Bathurst Street	138	Yonge Street and Scott Drive/Bantry Avenue		
120	Major Mackenzie Drive East and Baker Avenue	139	Yonge Street and Spruce Avenue		
121	Major Mackenzie Drive East and Church Street South	140	Yonge Street and Weldrick Road West / Weldrick Road East		

- nge Street and Westwood Lane / Beresford Drive
- nge Street and Yonge Street at Vishnu Temple
- nge Street and Yongehurst Road
- nge Street and Garden Avenue / Highway 7 -
- nge Street Ramp





# **Town of Richmond Hill Sign Restricted Intersections**

# **City of Vaughan Sign Restricted Intersections**

The bold lines on the map indicate roads owned by York Region. Any municipal road that crosses one of these Regional roads is considered a Regional intersection.

- 31 Bathurst Street and Centre Street 32 Dufferin Street and Centre Street Highway 27 and Rutherford Road 33 Highway 7 and Commerce Street 34 35 Highway 7 and Costa Road Highway 7 and Creditstone Road 36 Highway 7 and Edgeley Boulevard/Interchange Way 37 Highway 7 and Exit 29 38 Highway 7 and Highway 400 39 40 Highway 7 and Jane Street 41 Highway 7 and Langstaff Road 42 Highway 7 and Maplecrete Road Highway 7 and Millway Avenue 43 44 Highway 7 and Pine Valley Highway 7 and Weston Road 45 46 Keele Street and Highway 7 47 Keele Street and Major Mackenzie Drive West Major Mackenzie Drive West and Jackson Street 48 49 Pine Valley Drive and Langstaff Road Yonge Street and Meadowview Avenue/Yonge Street at Auto Mall Plaza 50 101 Bathurst Street and Carrville Road/Rutherford Road
- 110

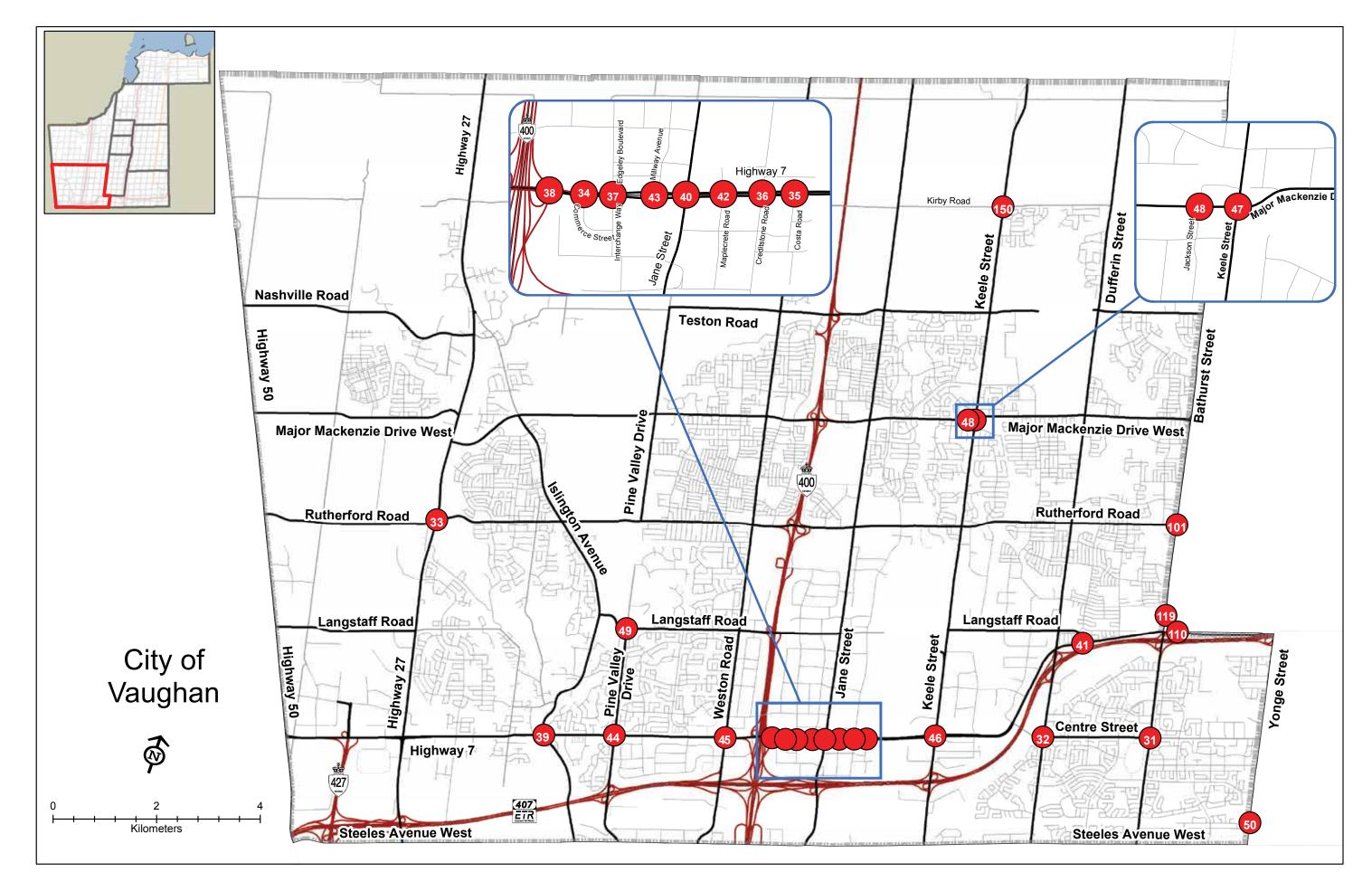
Highway 7 and Highway 7- Bathurst Street Ramp



Highway 7- Bathurst Street Ramp and Bathurst Street



Keele Street and Kirby Road





# **City of Vaughan Sign Restricted Intersections**

# Town of Whitchurch-Stouffville Sign Restricted Intersections

- 145 Ninth Line and Cedarvale Boulevard
- 146 Ninth Line and Mitchell Avenue
- 147 Ninth Line and Second Street





# YORK REGION

17250 Yonge Street, Newmarket, Ontario L3Y 6Z1 1-877-464-9675 ext. 75700 | permits@york.ca



