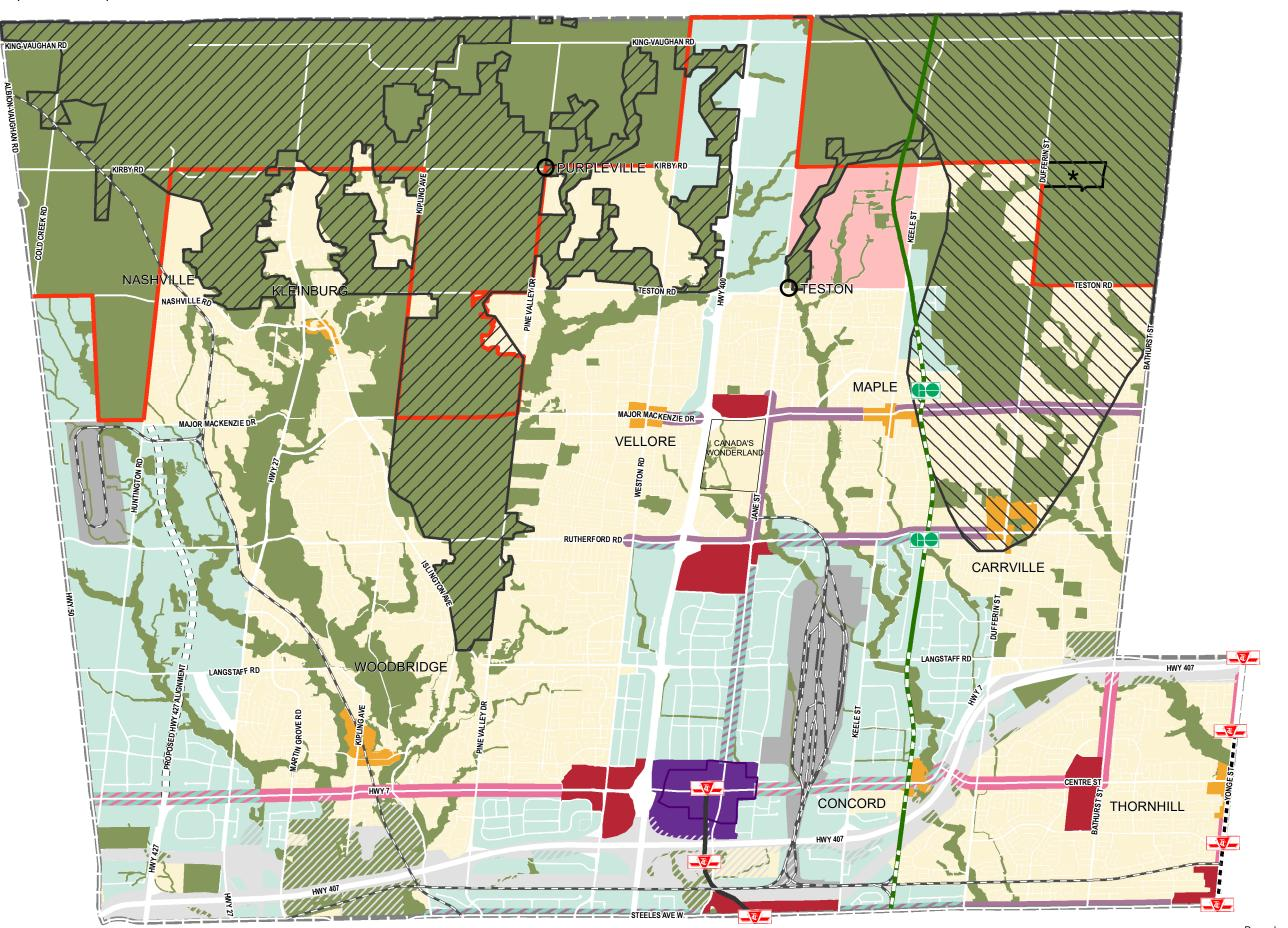
SCHEDULES

Schedule 14C Areas Subject to Site Specific Plans

Schedule 1	Urban Structure
Schedule 1A	Urban Area
Schedule 1B	Areas Subject to Policy 9.1.2.3 - Vaughan's Established Large-Lot Neighbourhoods
Schedule 2	Natural Heritage Network
Schedule 3	Environmentally Sensitive Areas and Areas of Natural and Scientific Interest
Schedule 4	Oak Ridges Moraine Conservation Plan and Greenbelt Plan Areas
Schedule 5	Mineral Aggregate Resources
Schedule 6	Aquifer Vulnerability
Schedule 7	Landform Conservation
Schedule 8	Special Policy Areas
Schedule 9	Future Transportation Network
Schedule 10	Major Transit Network
Schedule 11	Wellhead Protection Areas
Schedule 12	TransCanada Pipe Facilities
Schedule 13	Land Use Designations
Schedule 14A	Areas Subject to Secondary Plans
Schedule 14B	Areas Subject to Area Specific Plans



SCHEDULE 1



Urban Structure

Urban Boundary

Urban Growth Centre Boundary

Stable Areas

Natural Areas and Countryside

Community Areas

New Community Areas

Employment Areas

Rail Facilities

Intensification Areas

Vaughan Metropolitan Centre (Regional Centre)

(Regional Centre

Primary Centres

Local Centres

Regional Intensification Corridors

Regional Intensification Corridors within Employment Areas

Primary Intensification Corridors

Primary Intensification Corridors within Employment Areas

Parkway Belt West Lands

----- Railway

■■■ Subway Extension

■ ■ Proposed Subway Extension

■●● GO Transit Network

Greenbelt Plan Area¹

Oak Ridges Moraine Conservation Plan Area¹

O Hamlet

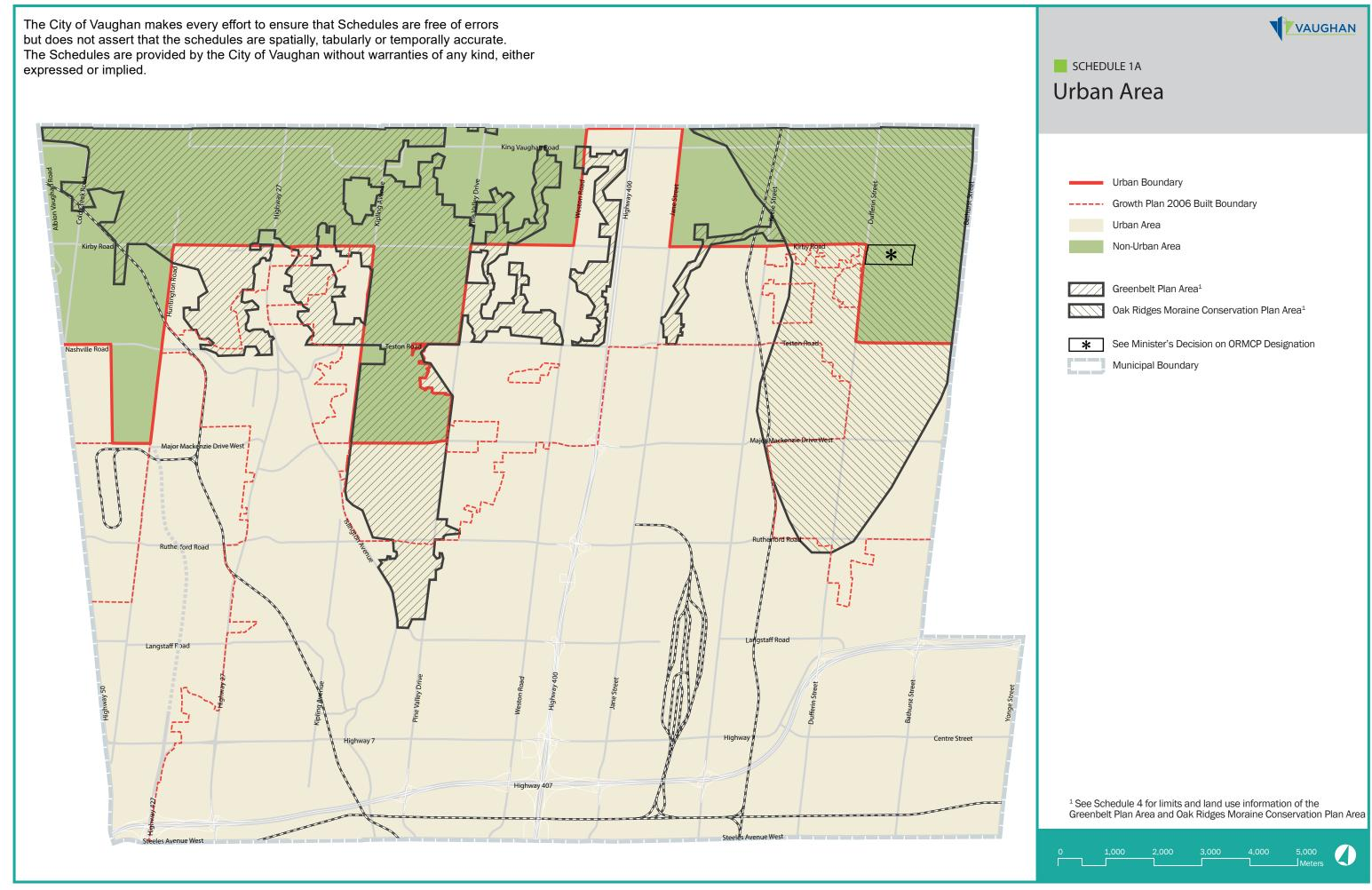
See Minister's Decision on ORMCP Designation

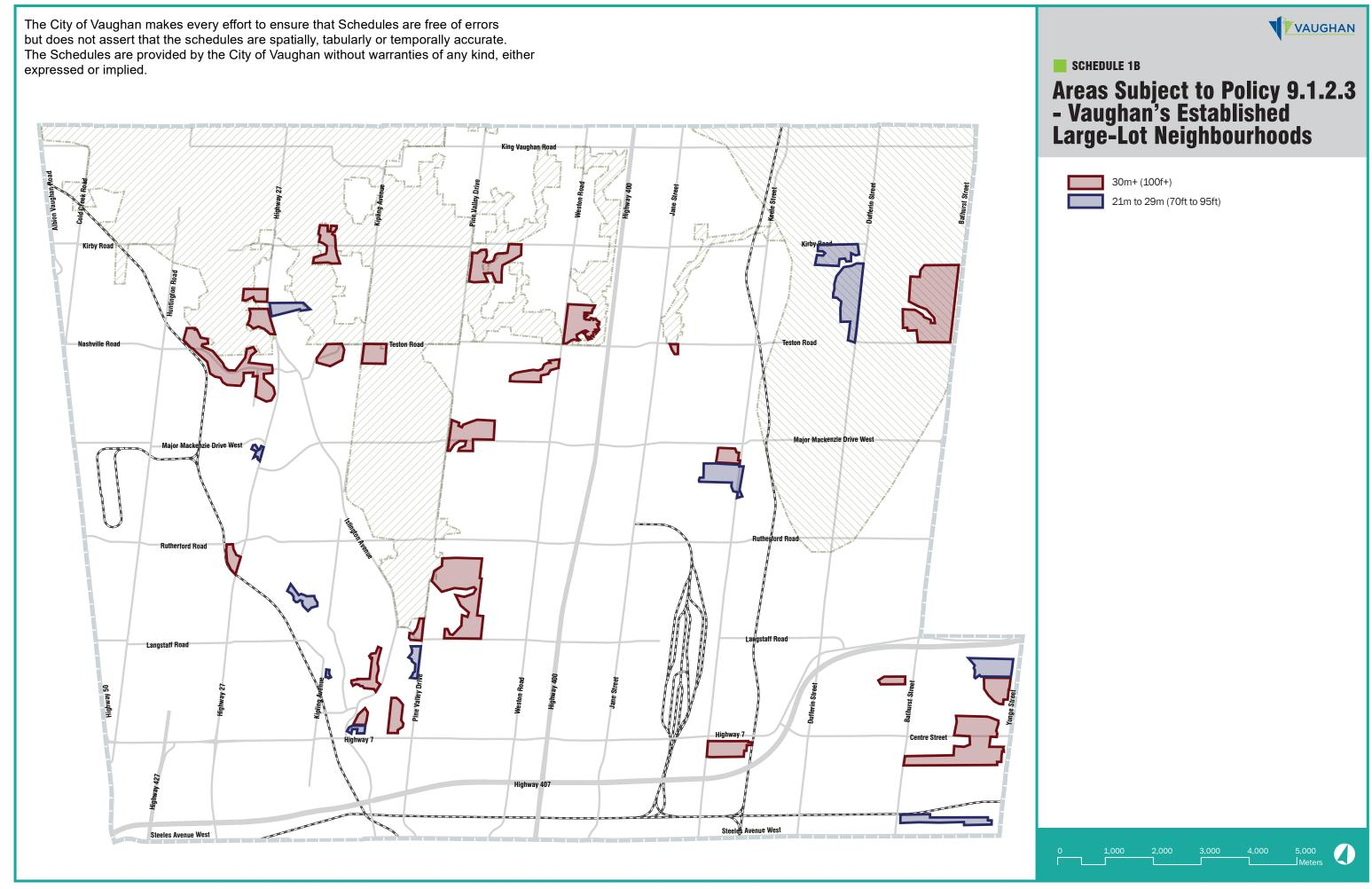
Municipal Boundary

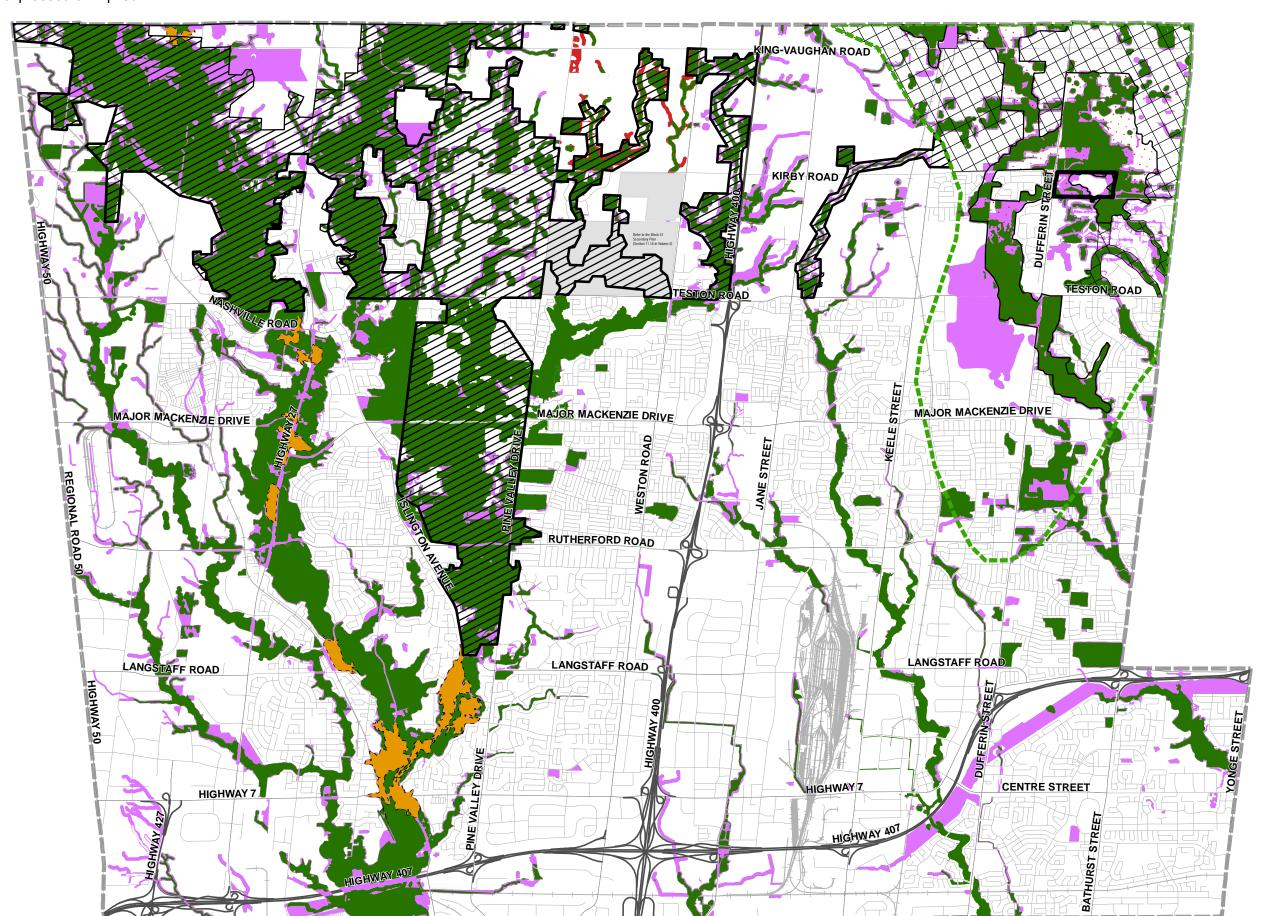
See Schedule 4 for limits and land use information of the Greenbelt Plan and Oak Ridges Moraine Conservation Plan Area







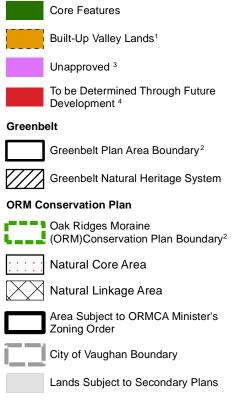




SCHEDULE 2



Natural Heritage Network



The policy text in Chapter 3 prevails over the mapping shown on Schedule 2 in determining the Natural Heritage Network. Core features shall be precisely delineated on a site-by-site basis through the approval of the Planning Act Applications supported by appropriate technical studies. Refinements to the NHN may occur through Secondary Plan or development approval processes and shall be reflected on this schedule without the need for an Official Plan Amendment. Where the schedule does not accurately reflect an existing development approval, the schedule may be updated without the need for an Official Plan Amendment.

For watercourses and waterbodies outside of well-defined valleys, the vegetation protection zone is to be established according to the policies in Chapter 3.

Enhancement areas are identified conceptually on Schedule 2 and the text shall be consulted to determine the final location and design.

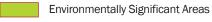
- 1) Data provided by Urban Strategies.
- See Schedule 4 for limits and the land use information of the Greenbelt Plan Area and the Oak Ridges Moraine Conservation Plan Area.
- Sites under consideration for Core Feature additions, Core Feature deletions, or classification as an Enhancement Area.
- 4) Sites under consideration for Core Feature additions, or classification as an Enhancement Area to be determined through appropriate technical studies during the secondary plan and/or the development approval process.

Meters 0 600 1,200 1,800 2,400 3,000



SCHEDULE 3

ESAs & ANSIs



Areas of Natural and Scientific Interest

Greenbelt Plan Area¹

Oak Ridges Moraine Conservation Plan Area¹

See Minister's Decision on ORMCP Designation

Municipal Boundary

 $^{
m 1}$ See Schedule 4 for limits and land use information of the Greenbelt Plan Area and Oak Ridges Moraine Conservation Plan Area

Index of Environmentally Significant Areas

	Area Name	ESA #	Watershed
Α	Boyd's Rock Cress	20	Humber River
В	Boyd Forest	29	Humber River
С	Carex Peckii Area No. 2	23	Humber River
D	Clarence Street Forest	16	Humber River
E	East Humber River	127	Humber River
F	Elder Mills Forest	17	Humber River
G	Glassgo	32	Humber River
Н	Graham's Forest	24	Humber River
1	Graham's Forest Complex	25	Humber River
J	Graham's Woods	27	Humber River
K	King-Vaughan Complex	137	Humber River
L	King Creek Forest	56	Humber River
M	Kortright Area	28	Humber River
N	McFayden Forest	30	Humber River
0	McLeans's Forest	26	Humber River
Р	Pine Grove Forest	19	Humber River
Q	Pine Valley Forest	21	Humber River
R	Smith's Beech Forest	18	Humber River
S	Sprengel's Forest	31	Humber River
T	Woodbridge Cut	15	Humber River
U	Baker's Wood's	128	Don River
V	McGill Area	73	Don River

Index of Areas Natural and Scientific Interest

Area Name

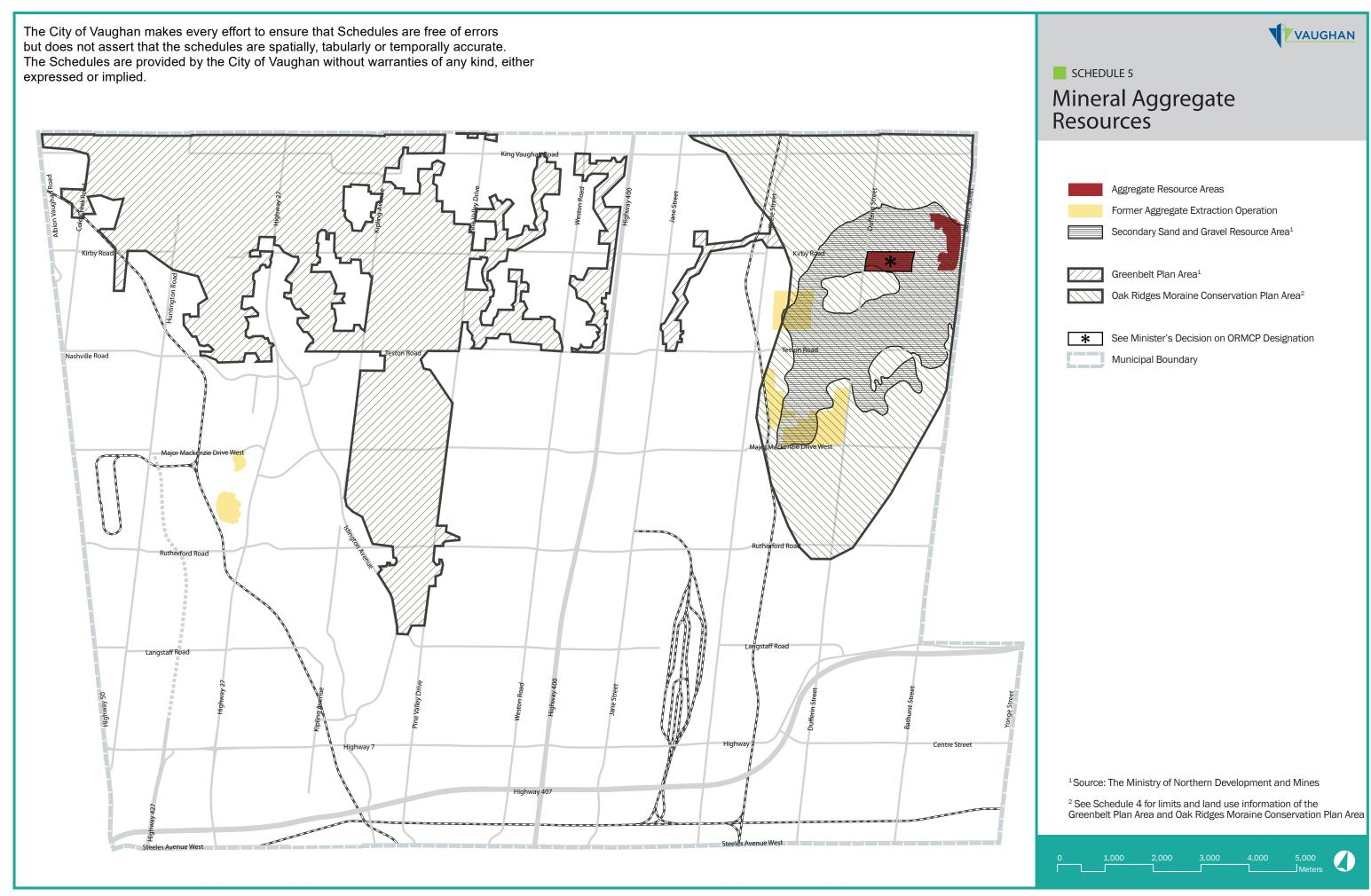
- 1 Woodbridge Cut
- 2 Boyd Conservation Area & Adjacent Lands
- 3 Bakers Woods
- 4 Kleinburg Woodlots
- 5 Humber River
- Maple Uplands and Kettle Wetlands
- Oak Ridges Moraine Maple Spur

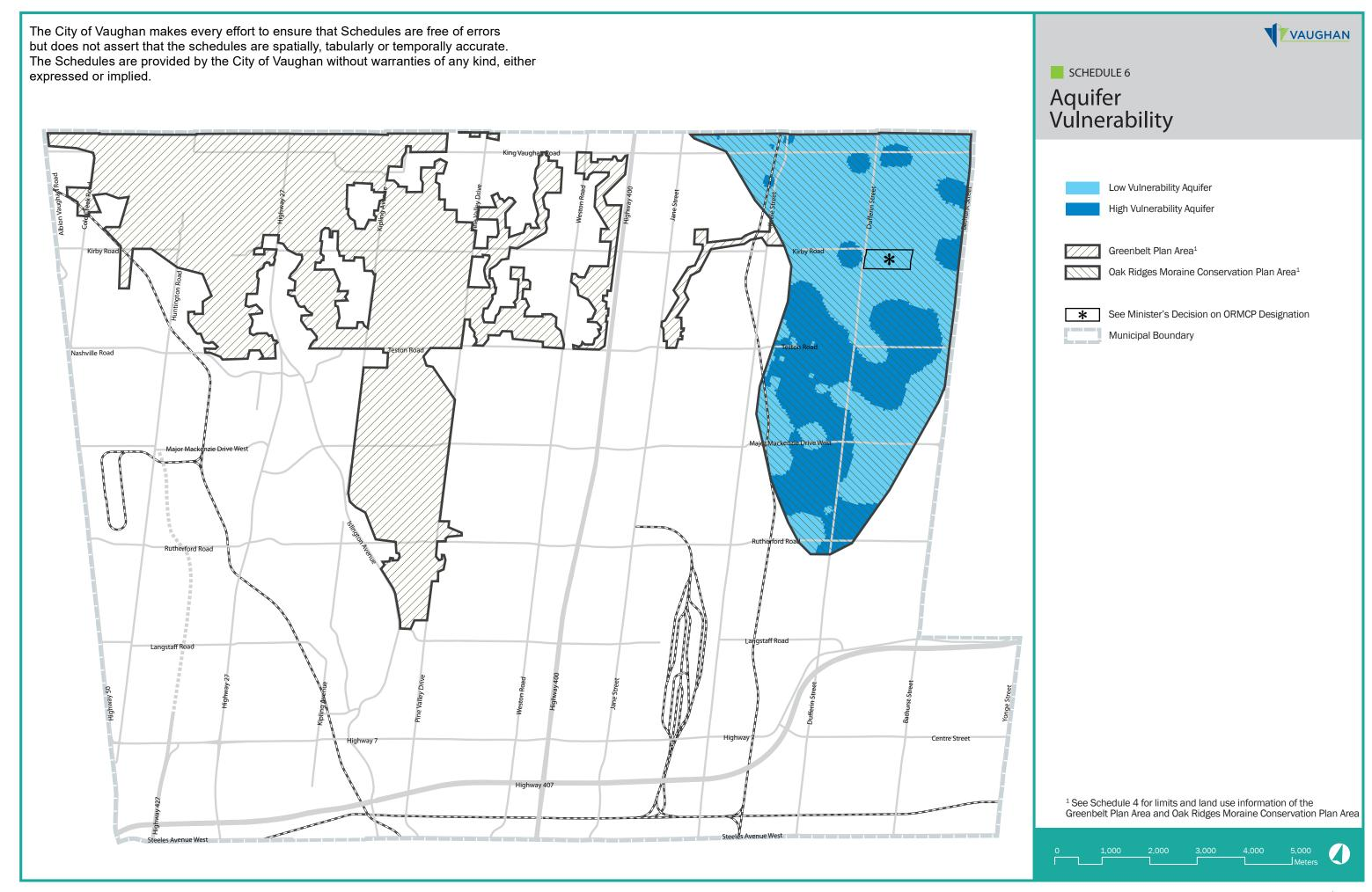
Provincially Significant Provincially Significant Provincially Significant Regionally Significant Regionally Significant Regionally Significant Regionally Significant

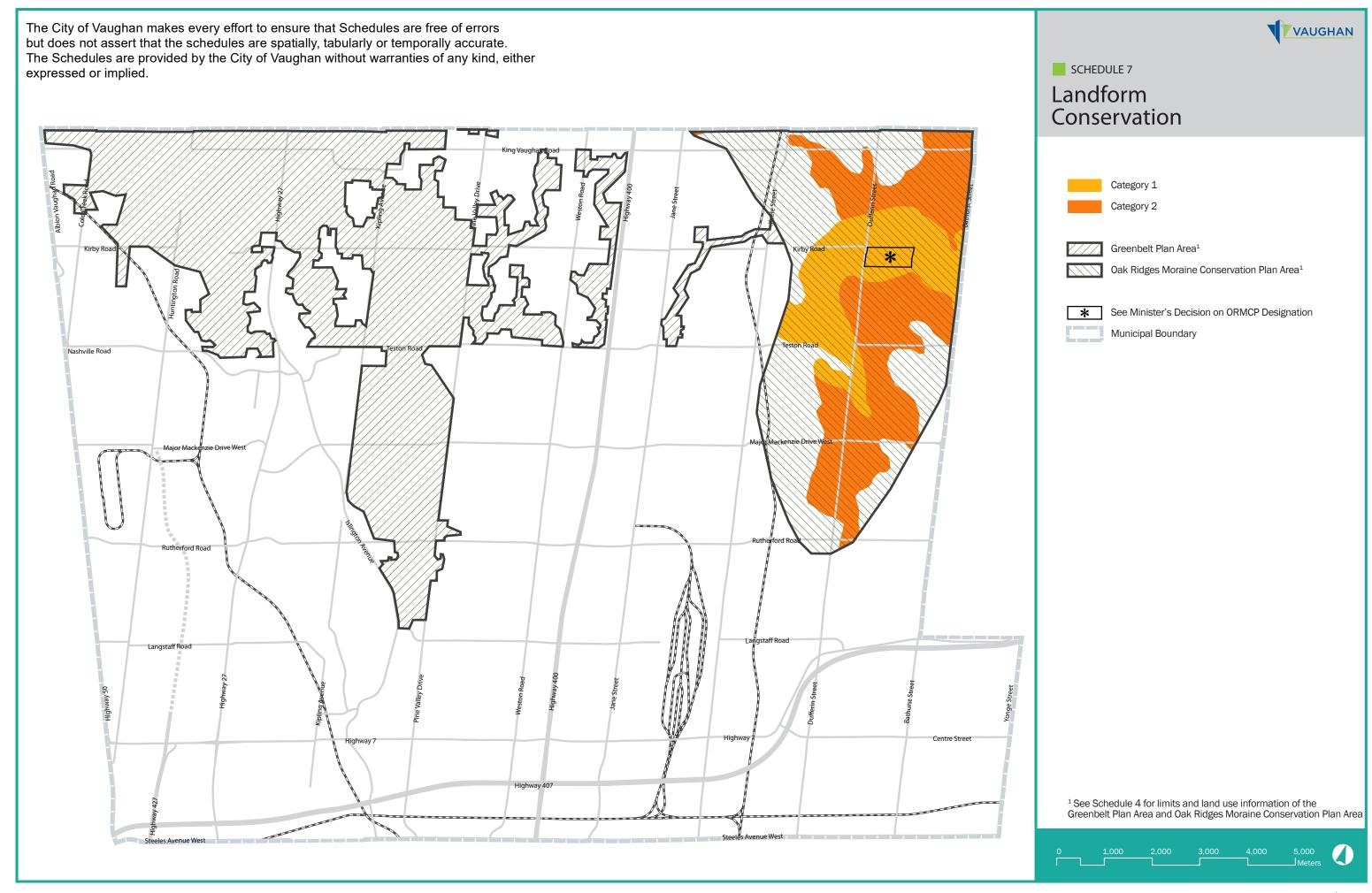
1,000 2,000 3,000 4,000 5,000 Meters

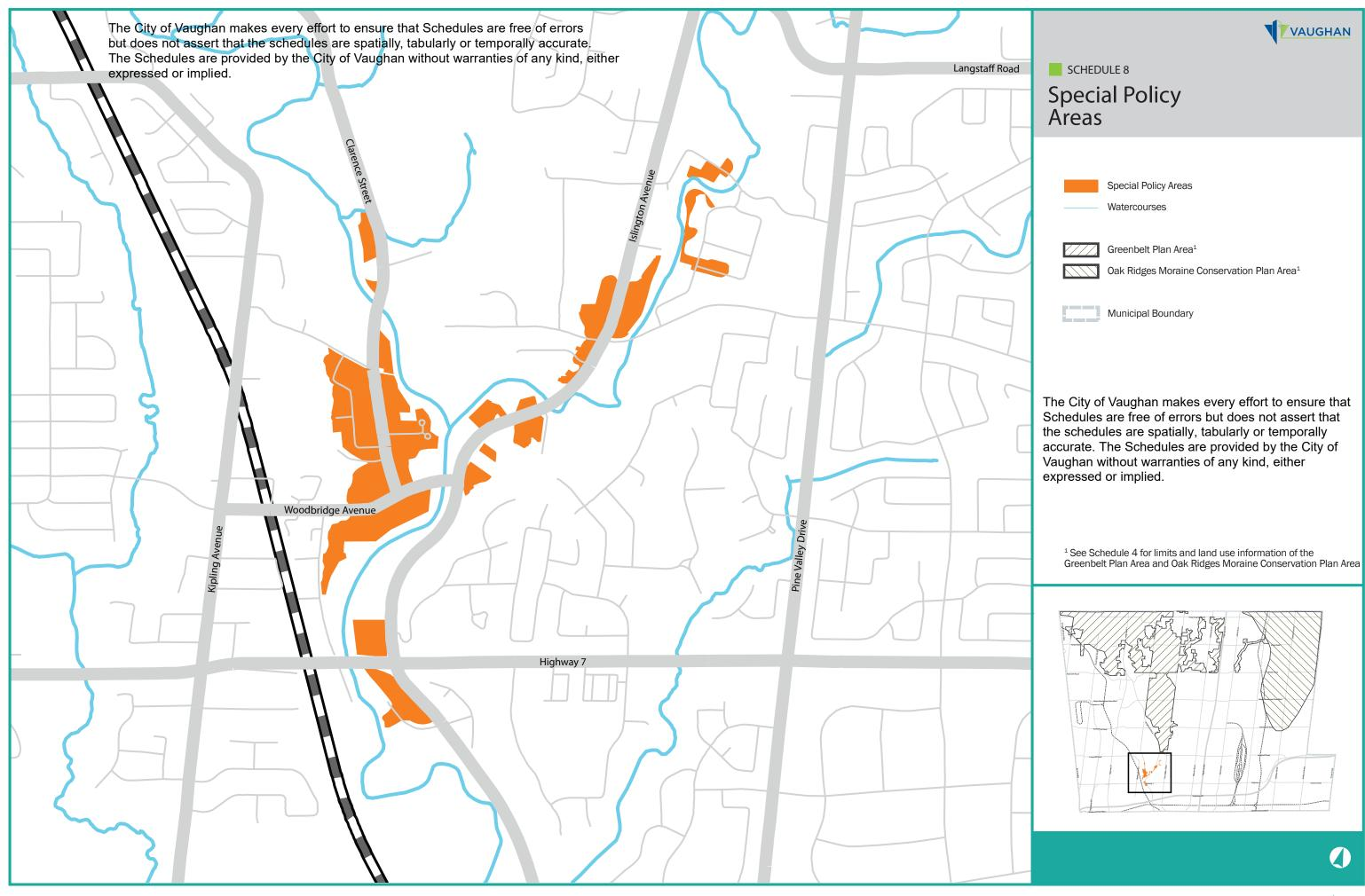


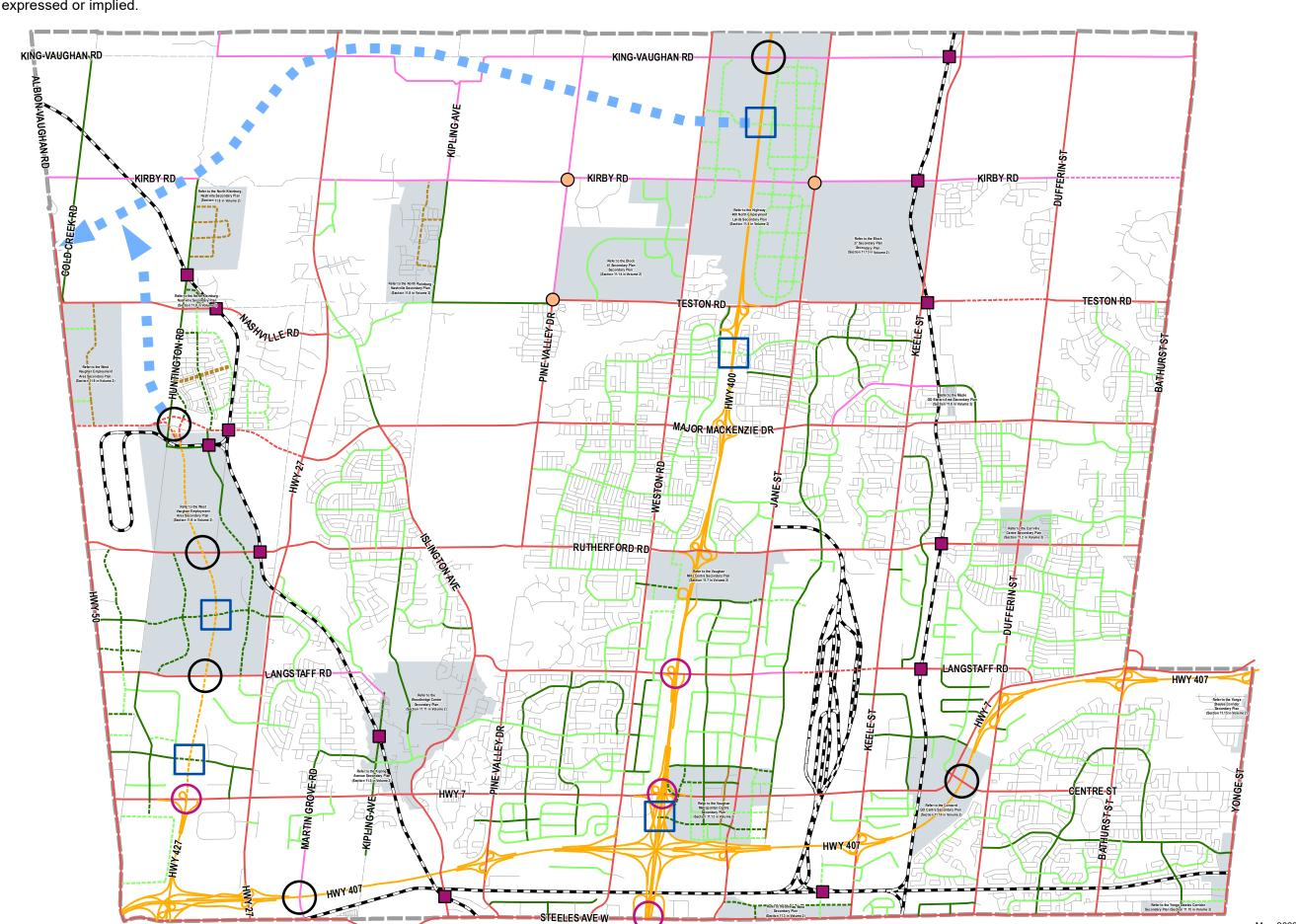
The City of Vaughan makes every effort to ensure that Schedules are free of errors but does not assert that the schedules are spatially, tabularly or temporally accurate. VAUGHAN The Schedules are provided by the City of Vaughan without warranties of any kind, either SCHEDULE 4 expressed or implied. OakRidges Moraine Conservation Plan & Greenbelt Plan Areas Greenbelt Greenbelt Plan Area Greenbelt Natural Heritage System Greenbelt Countryside ■ ■ ■ Greenbelt Plan External Linkages Oak Ridges Moraine Oak Ridges Moraine Conservation Plan Area Oak Ridges Moraine Settlement Area Oak Ridges Moraine Natural Core Oak Ridges Moraine Natural Linkage Oak Ridges Moraine Countryside See Minister's Decision on ORMCP Designation Municipal Boundary











SCHEDULE 9



Future Transportation Network

Freeway (Provincial)

Major Arterial (Regional)

Minor Arterial (36m)

Major Collector (26m)

Minor Collector (24m proposed/23m existing)

Special Classification (Refer to Secondary Plans)

— Local

—— Proposed New Road Link¹

GTA West Corridor² and Hwy. 427 extension³

O Interchange Improvements

New Interchanges

Future Hwy 400 Series Road Crossings

Grade Seperation

Jog Elimination

Railway

Areas Subject to Secondary Plans

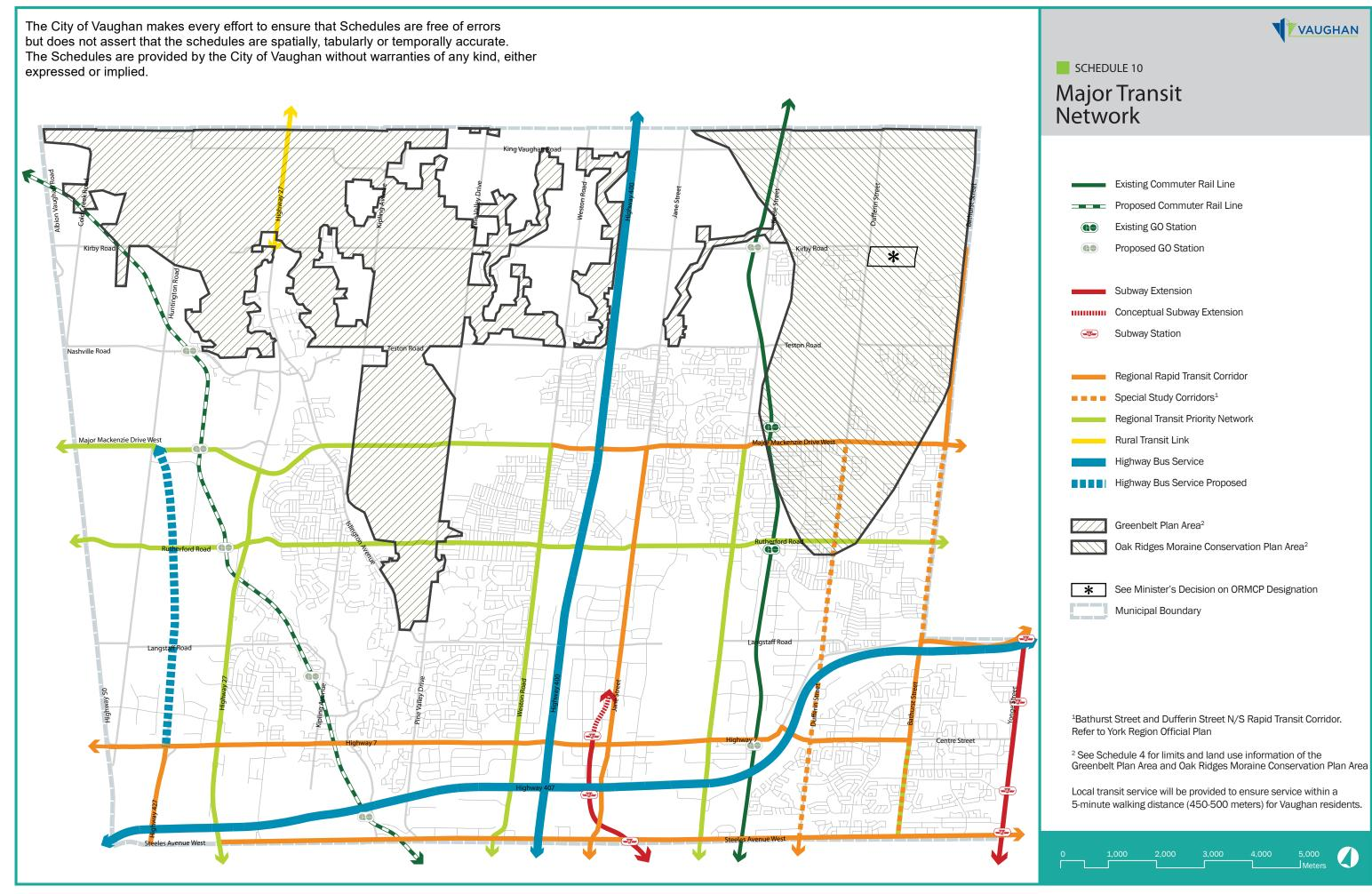
City of Vaughan Boundary

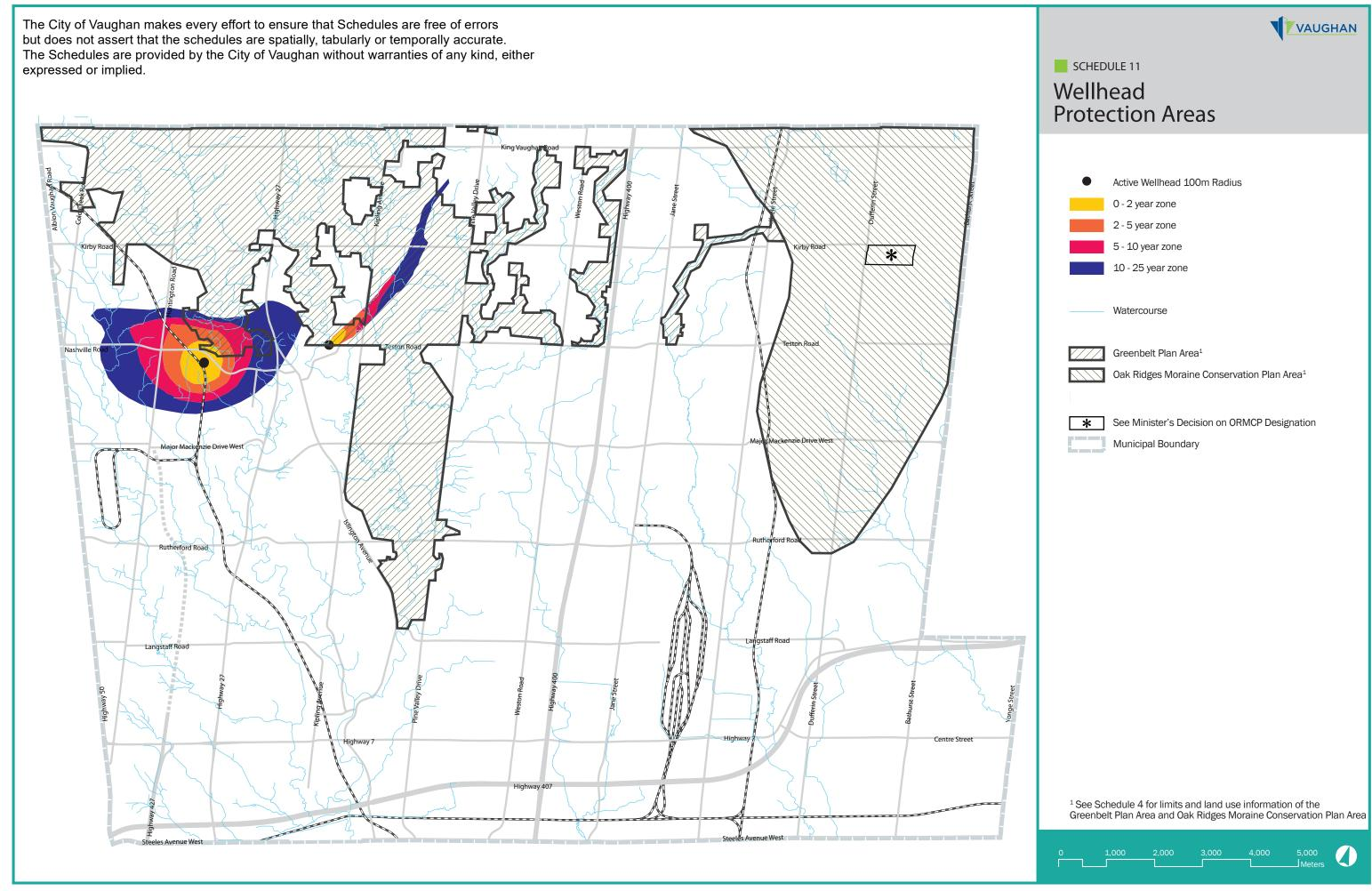
¹Alignments are conceptual

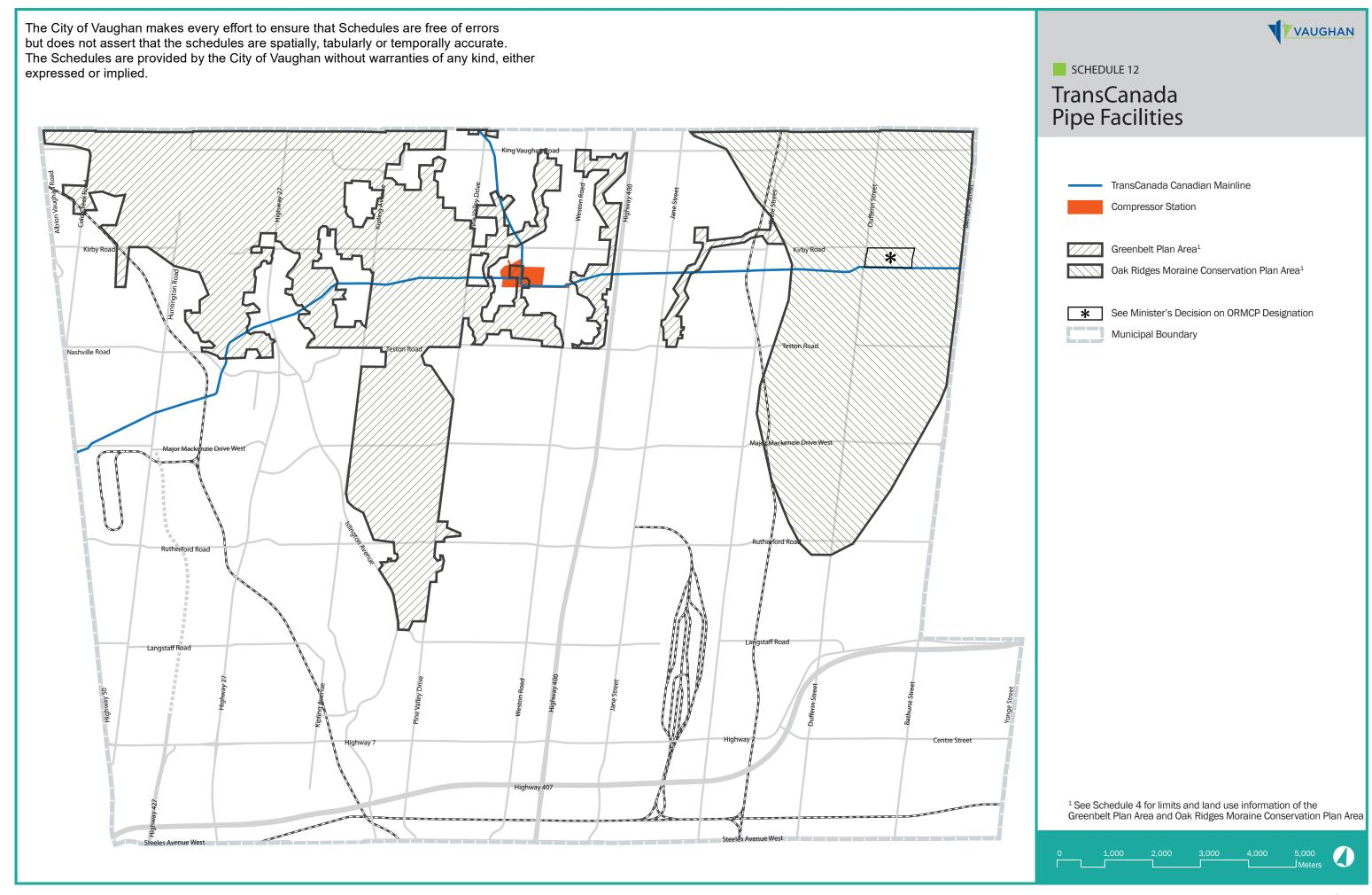
²Alignments are conceptual and subject to an Environmental Assessment

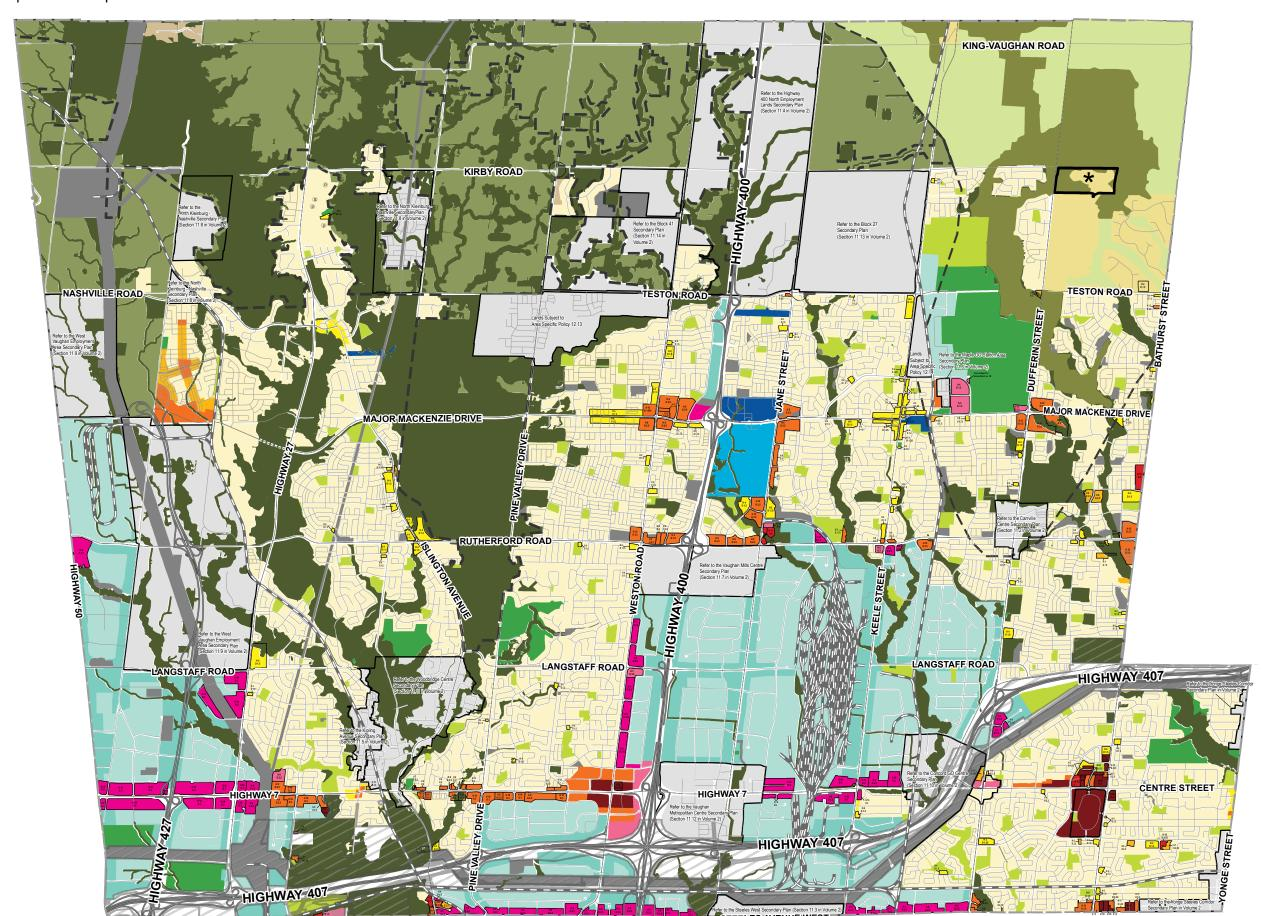
³Alignment and Corridor are currently under consideration by the Province











SCHEDULE 13



Land Use

Natural Areas

Parks

Private Open Spaces

Agricultural

Rural

Low-Rise Residential

Low-Rise Mixed-Use

Mid-Rise Residential

Mid-Rise Mixed-Use

High-Rise Residential

High-Rise Mixed-Use

Community Commercial Mixed-Use

Employment Commercial Mixed-Use

General Employment

Prestige Employment

Major Institutional

New Community Areas Theme Park and Entertainment

Parkway Belt West Lands

Infrastructure and Utilities

Lands Subject to Secondary Plans or Particular Area Specific Plans¹

Roads

---- Railway

Natural Core Area

Natural Linkage Area

Countryside

Hamlets


Area Subject to ORMCA Minister's Zoning Order

Municipal Boundary

Proposed Park²

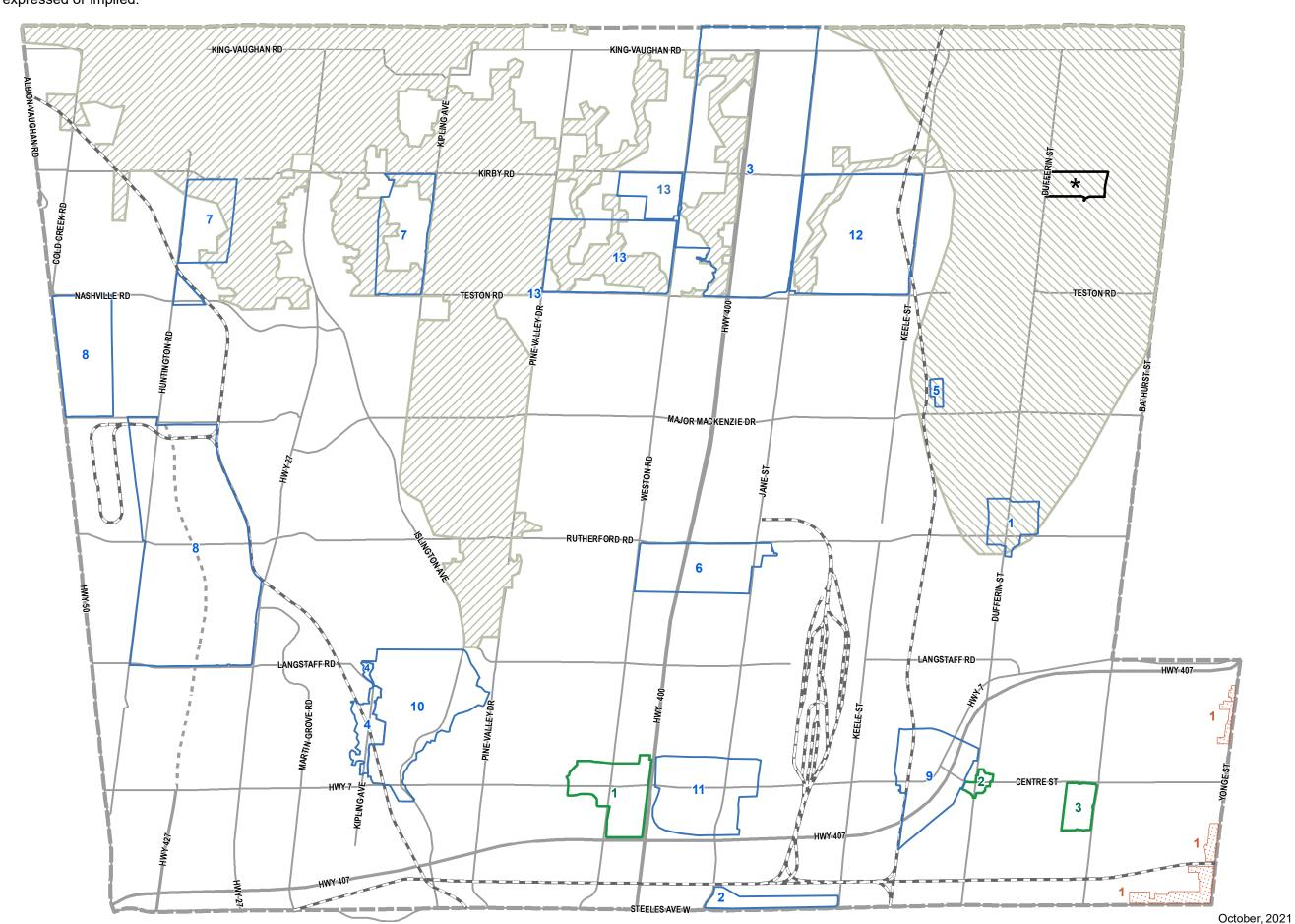
(S) Proposed School²

Refer to Schedules 14B-C for Lands Subject to Area and Site Specific Policies in Volume 2
 Locations are conceptual and may be modified without an amendment to this plan.



600 1,200 1,800 2,400 3,000

May, 2022



SCHEDULE 14A



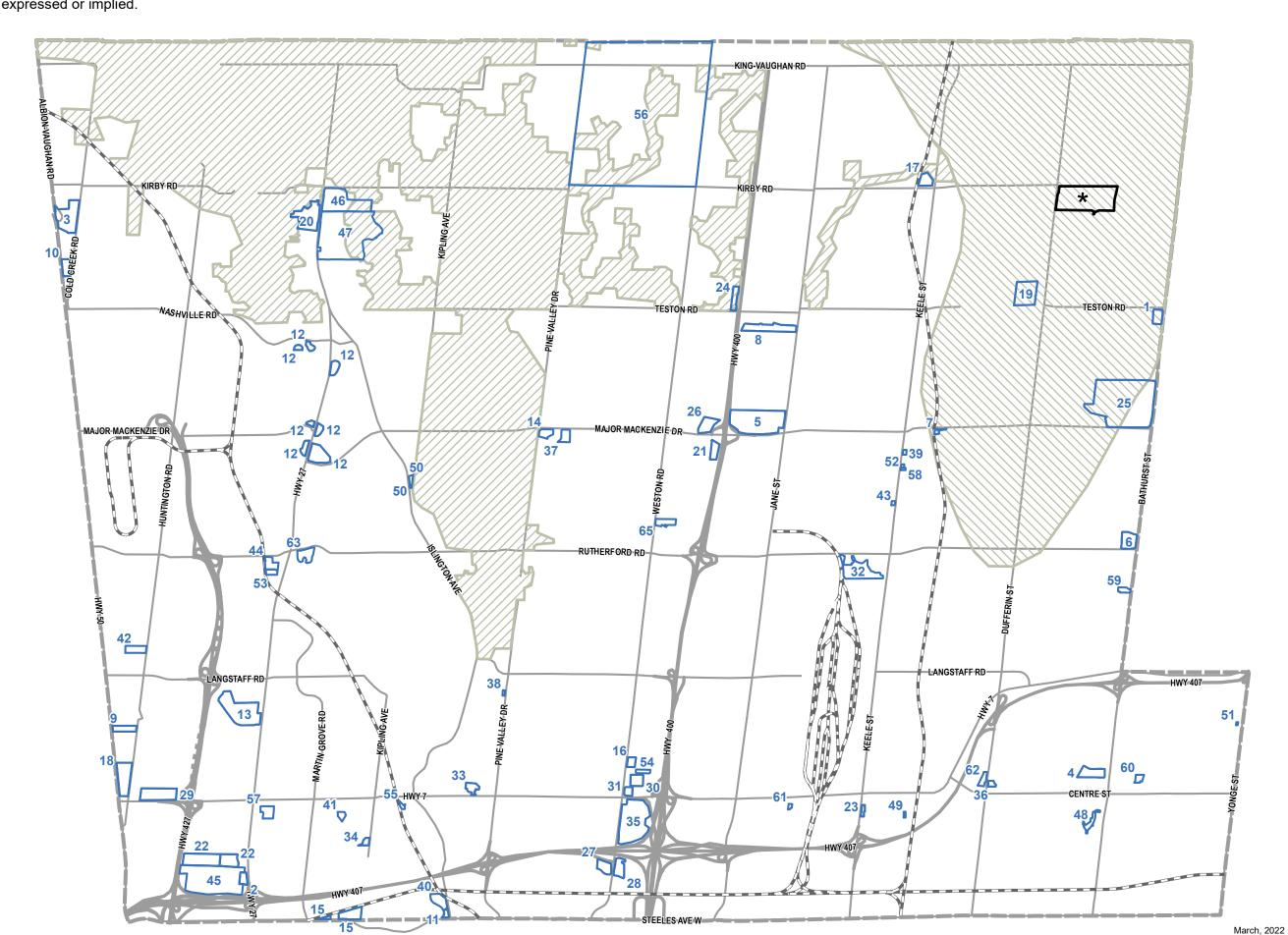
Areas Subject to Secondary Plans

Site #, Name, and Chapter
1, Carrville Centre, 11.2
2, Steeles West, 11.3
3, Highway 400 North Employment Lands, 11.4
4, Kipling Avenue, 11.5
5, Maple GO Station Area, 11.6
6, Vaughan Mills Centre, 11.7
7, North Kleinburg - Nashville, 11.8
8, West Vaughan Employment Area, 11.9
9, Concord GO Centre, 11.10
10, Woodbridge Centre, 11.11
11, Vaughan Metropolitan Centre, 11.12
12, Block 27, 11.13
13, Block 41, 11.14
Secondary Plan Areas to be Approved (adopted by Council on Sept. 7, 2010)
1, Yonge Steeles Corridor
Required Secondary Plan Areas
1, Weston Rd. & Highway 7
2, Dufferin St. & Centre St.
3, Promenade Mall
See Minister's Decision on ORMCP Designation
City of Vaughan Boundary

Meters 600 1,200 1,800 2,400 3,000

The City of Vaughan makes every effort to ensure that Schedules are free of errors but does not assert that the schedules are spatially, tabularly or temporally accurate. The Schedules are provided by the City of Vaughan without warranties of any kind, either expressed or implied. NASHVILLE-ROAD 12 5 MAJOR MAGKENZIE DR LANGSTAFF-RD 11 4 几 1,240 1,860 2,480 3,100

VAUGHAN **SCHEDULE 14B Areas Subject to Area Specific Plans** Site #, Name, and Chapter 1, Heritage Conservation Districts, 12.2 2, Keele Valley Landfill Area, 12.3 3, Kleinburg Core, 12.4 4, Adult Entertainment Uses, 12.5 5, NE Quadrant of Major Mackenzie Dr. & Weston Rd., 12.6 6, Block 61 West - Nashville Heights, 12.7 7, Yonge Street Corridor in Thornhill, 12.8 8, Centre Street Corridor, 12.9 9, Kipling Avenue & Highway 7, 12.10 10, Bathurst & Centre Street, 12.11 11, Huntington Business Park, 12.12 12, Block 40/47, 12.13 13, Maple Industrial Area, 12.14 14, NE Quadrant of Kipling Ave. & Highway 7, 12.15 See Minister's Decision on ORMCP Designation Municipal Boundary



SCHEDULE 14C



Areas Subject to Site Specific Plans

Site #, Name, Chapter

- 1, SW Corner of Bathurst St. & Teston Rd., 13.2
- 2, 7242 Highway 27, 13.3
- 3, 11245 Highway 50, 13.4
- 4, Thornhill Liberty Lands, 13.5
- 5, Vaughan Healthcare Campus, 13.6
- 6, NW Corner of Rutherford Rd. & Bathurst St., 13.7
- 7, 2057 Major Mackenzie Dr., 13.8
- 1, 2007 Major Mackenzie Br., 10
- 8, Ahmadiyya Campus, 13.9
- 9, 8151 Highway 50, 13.10
- 10, 10901 Highway 50, 13.11
- 11, Steeles/Islington Ave. Services Review Area, 13.12
- 12, Valley Policy Areas, 13.13
- 13, 2107638/RioCan/SRF Vaughan, 13.14
- 14, 4433, 4455 & 4477 Major Mackenzie Dr., 13.15 (OPA #49)
- 15, NW Corner of Steeles Ave. W & Kipling Ave. S, 13.16
- 16, 7979 Weston Rd., 13.17
- 17, NW Corner of Keele St. & Kirby Rd., 13.18
- 18, Huntington South, 13.19
- 19, 1600 Teston Rd., 13.20
- 20, North Humber Extension, 13.21
- 21, 77 Eagleview Ht., 13.22 (OPA #7)
- 22, Parkwaybelt West Amendment Areas, 13.23
- 23, 7615-7675 Keele St., 13.24
- 24, 3400 Teston Rd., 13.25
- 25, NW Corner of Major Mackenzie Dr. & Bathurst St., 13.26
- 26, NE Corner of Cityview Blvd. & Major Mackenzie Dr., 13.27
- 27, 30 & 70 Aviva Park Dr., 13.28 (OPA #5)
- 28, SE Corner of Weston Rd. & Highway 407, 13.29
- 29, NW Corner of Highway 427 & Highway 7, 13.30
- 30, 140 Northview Blvd., 13.31
- 31, NE Corner of Weston Rd. & Highway 7, 13.32
- 33, 4650 Highway 7, 13.34 (OPA #11)
- 34, Kipling Ave. S, 13.35
- 35, Colossus Centre, 13.36
- 36, 7803 & 7815 Dufferin St., 13.37 (OPA # 17)
- See Minister's Decision on ORMCP Designation

Municipal Boundary

Note: Legend details for sites 37 and onward are shown on next page





SCHEDULE 14C

Areas Subject to Site Specific Plans



Site #, Name, and Chapter □ 37, 11, 31 & 51 Woodend Pl. & Blk 4265m-4149, 13.38 (OPA #19) □ 38, Rear Portion of 61, 71 & 83 Hayhoe Ave., 13.39 (OPA #18) □ 39, 9869, 9881 & 9891 Keele St., 13.40 (OPA #25) ☐ 40, 7082 Islington Ave., 13.41 (OPA #27) ☐ 41, 77 Woodstream Blvd., 13.42 (OPA #31) ☐ 42, 8500 Huntington Rd., 13.43 (OPA #32) □ 43, 9560 & 9570 Keele St., 13.43 (OPA #36) 44, 6061 & 6079 Rutherford Rd. & 134 & 140 Simmons St., 13.45 (OPA #38) ☐ 45, 7300 Regional Rd. 27, 13.46 (OPA #45) ■ 46, 11363 Regional Rd. 27, 13.47 (OPA #47) □ 47, 11063 & 11191 Regional Rd. 27, 13.48 (OPA #48) ☐ 48; 1 Promenade Cir., 13.49 (OPA #46) ☐ 49, 23 Rockview Gd. & 10 Southview Dr., 13.50 (OPA #51) ☐ 50, 9681 & 9691 Islington Ave., 13.51 (OPA #52) ☐ 51, 5 Uplands Ave., 13.52 □ 52, 9785 & 9797 Keele St., 13.53 (OPA #54) ☐ 53, 10, 20 & 25 Di Benedetto Ln. & 110 Simmons St., 13.54 (OPA #55) ☐ 54, 15 Jevlan Dr. & 156 Chrislea Rd., 13.55 (OPA #67) ☐ 55, South End Wallace St., 13.56 ☐ 56, Block 42 Lands, 13.57 ☐ 57, 131 & 155 Regalcrest Crt.,13.58 □ 58, 9773 Keele St., 13.59 (OPA #62) ☐ 59, 9000 Bathurst St., 13.60 (OPA #66) □ 60, 300 Atkinson Ave., 13.61 (OPA #65) ☐ 61, South (rear) Portion of 2685 Highway 7 & 44 Killaloe Rd., 13.62 (OPA #64) ☐ 62, 7850 Dufferin St.,13.63 (OPA #71) ☐ 63, 5859 Rutherford Rd., 13.64 □ 65, North East Corner of Weston Rd. and Comdel Blvd., 13.66 (OPA #83) * See Minister's Decision on ORMCP Designation Municipal Boundary

Note: Legend details for sites 1-36 are shown on previous page